RESOLUTION NO. 1359

A RESOLUTION ACCEPTING A SPECIAL WARRANTY DEED - STATUTORY FORM ASSOCIATED WITH THE CONSTRUCTION OF THE PUBLIC IMPROVEMENTS FOR LOCAL IMPROVEMENT DISTRICT NO. 12-95-ST, CANYON CREEK ROAD NORTH; GRANTOR, TEKTRONIX, INC.

WHEREAS, Resolution No. 1255, a Resolution authorizing the City of Wilsonville to negotiate and acquire land for the construction of public improvements associated with Local Improvement District No. 12-95-ST, Canyon Creek Road North, authorized the acquisition of certain property and property interests; and

WHEREAS, the City Engineer has approved the legal description of the land recited in the Special Warranty Deed - Statutory Form and the City Attorney has approved the legal form of the Special Warranty Deed - Statutory Form,

NOW, THEREFORE, THE CITY OF WILSONVILLE RESOLVES AS FOLLOWS:

1. The Special Warranty Deed - Statutory Form, a copy of which is marked Exhibit 1, attached hereto and incorporated herein, is hereby accepted by the City of Wilsonville. For purposes of location, the Ticor Title Ins. locational sketch as part of Report No. C649033 is marked Exhibit 2, attached hereto and incorporated herein.

2. The City of Wilsonville authorizes payment of the consideration recited therein.

ADOPTED by the City Council of the City of Wilsonville at a regular meeting thereof this 3rd day of March, 1997.

CHARLOTTE LEHAN, Mayor

RESOLUTION NO. 1359

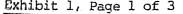
Page 1 of 2

ATTEST:

Sandie C.King SANDRA C. KING, CMC, City Recorder

SUMMARY OF VOTES:

Mayor Lehan	Yes
Councilor MacDonald	Yes
Councilor Luper	Yes
Councilor Helser	Yes
Councilor Barton	Yes



AFTER RECORDING, RETURN TO:

CITY RECORDER
CITY OF MILSONVILLE
30000 SH Town Center Loop E.
Wilsonville, OR 97070

UNTIL A CHANGE IS REQUESTED, ALL TAX STATEMENTS SHALL BE SENT TO THE FOLLOWING ADDRESS:

	OF WILSO			
30000	SH Town	Center	Loop	Ε.
Wilson	wille,	OR 970.	70	

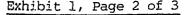
SPECIAL WARRANTY DEED - STATUTORY FORM

Tektronix, Inc., an Oregon corporation, Grantor, conveys and specially warrants to the City of Wilsonville, a municipal corporation, Grantee, the following real property free of encumbrances created or suffered by the Grantor except those set forth on Exhibit A attached hereto:

> A tract of land situated in the Northeast onequarter of the Southwest one-quarter, Section 12, Township 3 South, Range 1 West, Willamette Meridian, in the City of Wilsonville, County of Clackamas and State of Oregon, described as follows:

> Beginning at a point which is South 937.04 feet and West 945.71 feet of a 3/4 inch iron pipe marking the center of Section 12, Township 3 South, Range 1 West, Willamette Meridian, in the City of Wilsonville, County of Clackamas and State of Oregon, which is on the South line of that certain tract conveyed to Everett I. Hobbs and Edna Hobbs, his wife, by deed recorded August 15, 1969, Fee No. 69-17444; thence North 88° 52' 57" West 30.50 feet to the Southwest corner of said Hobbs tract; thence North 01º 28' 29" East along the West line of said Hobbs tract, 25.00 feet; thence South 88° 52' 57" East 30.50 feet to a 5/8 inch iron rod; thence South 88° 52' 57" East 770.82 feet to a 5/8 inch iron rod; thence South 50° 57' 03" West 38.76 feet to a 5/8 inch iron rod; thence North 88° 52' 57" West 741.35 feet to the point of beginning.

The true consideration for this conveyance is \$7,500.



THIS INSTRUMENT WILL NOT ALLOW USE OF THE PROPERTY DESCRIBED IN THIS INSTRUMENT IN VIOLATION OF APPLICABLE LAND USE LAWS AND REGULATIONS. BEFORE SIGNING OR ACCEPTING THIS INSTRUMENT, THE PERSON ACQUIRING FEE TITLE TO THE PROPERTY SHOULD CHECK WITH THE APPROPRIATE CITY OR COUNTY PLANNING DEPARTMENT TO VERIFY APPROVED USES AND TO DETERMINE ANY LIMITS ON LAWSUITS AGAINST FARMING OR FOREST PRACTICES AS DEFINED IN ORS 30.930.

> January, 1997 Dated this <u>7th</u> day of Becember, 1996.

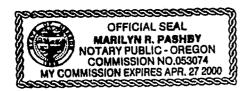
> > TEKTRONIX, INC.

John P. Karalis Bv:

Its: Sr. Vice President, Corporate Development and Secretary

STATE OF OREGON)) ss COUNTY OF CLACKAMAS)

This instrument was acknowledged before me on $\frac{1/7/97}{1996}$, 1996? by <u>JOHN P KARALIS</u> as <u>SR VICE PRES</u> of Tektronix, Inc., an Oregon corporation.



Notary Public for Oregon My commission expires: 4-. 27-2600

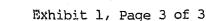


EXHIBIT A

- 1. Rights of the public in and to that portion lying within streets, roads and highways.
- Easement, including the terms and provisions thereof, 2. From: Geolph Failmezger and Izora Failmezger, husband and wife To: George W. Hicks, Jr. Recorded: June 14, 1968 68 11210 Fee: Records of Clackamas County, Oregon.
- 3. Easement, including the terms and provisions thereof, From: Adolph Failmezger and Izora Failmezger, husband and wife To: Everett L. Hobbs and Edna Hobbs, his wife Recorded: July 22, 1969 Fee: 69 13706, re-recorded August 15, 1969, Fee No. 6917444

Records of Clackamas County, Oregon.

4. City of Wilsonville Urban Renewal Ordinance, including the terms and provisions thereof,
Recorded: October 12, 1990
Fee: 90051076, as amended by instrument recorded July 16, 1991, Fee No. 91034796
Records of Clackamas County, Oregon.

