#### **RESOLUTION NO. 1316**

A RESOLUTION ACCEPTING A STREET DEDICATION, AND SIDEWALK AND PUBLIC UTILITY EASEMENT ASSOCIATED WITH THE CONSTRUCTION OF THE PUBLIC IMPROVEMENTS FOR LOCAL IMPROVEMENT DISTRICT NO. 12-95-ST, CANYON CREEK ROAD NORTH; GRANTOR, BURNS-WESTERN.

WHEREAS, Resolution No. 1275, a Resolution authorizing the City of Wilsonville to negotiate and acquire land for the construction of public improvements associated with Local Improvement District No. 12-95-ST, Canyon Creek Road North, authorized the acquisition of certain property and property interests.

NOW, THEREFORE, THE CITY OF WILSONVILLE RESOLVES AS FOLLOWS:

- 1. The street dedication, a copy of which is marked Exhibit 1, attached hereto and incorporated herein, is hereby accepted by the City of Wilsonville.
- 2. The sidewalk and public utility easement, a copy of which is marked Exhibit 2, attached hereto and incorporated herein, is hereby accepted by the City of Wilsonville.

ADOPTED by the City Council of the City of Wilsonville at a regular meeting thereof this 19th day of August, 1996, and filed with the Wilsonville City Recorder this date.

GERALD A KRUMMEL, Mayor

ATTEST:

SANDRA C. KING, City Recorder

## SUMMARY of Votes:

Mayor Krummel Yes

Councilor Lehan

Yes

Councilor Leahy

Yes

Councilor Hawkins

Absent

Councilor MacDonald Yes

## STREET DEDICATION FOR: Grantor - Corporation

KNOW ALL MEN BY THESE PRESENTS, that <u>BURNS-WESTERN</u>, hereinafter referred to as "GRANTOR" does hereby dedicate, donate, grant, transfer and convey to the CITY OF WILSONVILLE and its assigns for the use of the public as public way, street and road, forever, certain real property described as follows, to-wit:

SEE PARCEL 1 DESCRIPTION OF EXHIBIT "A" Legal Description AND EXHIBIT "A" Locational Map attached hereto, and incorporated by reference as if fully set forth herein.

TO HAVE AND TO HOLD the above described and dedicated premises unto the City of Wilsonville for the Public forever for the uses and purposes herein above mentioned; provided, however, in the event said premises are not used or cease to be used for public purpose, the premises shall revert to the GRANTOR.

The true and actual consideration paid for the transfer, stated in terms of dollars, is \$ 0.

THIS INSTRUMENT WILL NOT ALLOW USE OF THE PROPERTY DESCRIBED IN THIS INSTRUMENT IN VIOLATION OF APPLICABLE LAND USE LAWS AND REGULATIONS. BEFORE SIGNING OR ACCEPTING THIS INSTRUMENT, THE PERSON ACQUIRING FEE TITLE TO THE PROPERTY SHOULD CHECK WITH THE APPROPRIATE CITY OR COUNTY PLANNING DEPARTMENT TO VERIFY APPROVED USES AND TO DETERMINE ANY LIMITS ON LAWSUITS AGAINST FARMING OR FOREST PRACTICES AS DEFINED IN ORS 30,930.

IN WITNESS WHEREOF, the undersigned GRANTOR has executed this dedication, this				
Grantor(s): BURNS- WESTERN				
(Burg-Western) B Lift				
(Name of Duly Authorized Representative)				
Title				
STATE OF OREGON )				
County of Hulyser rach) ss				
On this day of				
known to me to be the person whose name subscribed to the within instrument and acknowledged that executed the same for the purposes therein contained.				
• • • • • • • • • • • • • • • • • • •				
IN WITNESS WHEREOF, I have hereunder set my hand and official seal on the day and year				
above written.				
OFFICIAL SEAL NOTARY PUBLIC FOR OREGON				
JACKIE CANNON V NO COLONIA DE LA COLONIA DE				
NOTARY PUBLIC - OREGON W My Commission Expires: 77-3 6-97				
After recolling a contract to the contract of				
CITY RECORDER				
CITY OF WILSONVILLE				
30000 SW Town Center Loop E.				
Wilsonville, OR 97070				

STATE OF OREGON	}	
County of	)ss )	
and State, personally appear known to me to be the perso	red n whose name subs	, before me, a notary public in and for said County cribed to the within instrument and acknowledged that oses therein contained.
IN WITNESS WH above written.	EREOF, I have he	ereunder set my hand and official seal on the day and year
		NOTARY PUBLIC FOR OREGON
		My Commission Expires:
APPROVED AS TO FORM this 3 ( day of   Michael E. Kohlhoff, City A City of Wilsonville, Oregon APPROVED AS TO LEGA thisday of	AL DESCRIPTION	
Mike Stone, P.E., City Engi City of Wilsonville, Oregon	neer	
ACCEPTED on behalf of the	ne City of Wilsonvil	lle, Oregon
thisday of	, 19	
Gerald A. Krunimel, Mayor	<del></del>	<del></del>
ATTESTED TO:		
Sandra C. King, City Recor	der	Date:



## DAVID EVANS AND ASSOCIATES, INC.



2828 SW Corbett Avenue

Portland, Oregon 97201

Tel: 503.223.6663

Fax: 503.223.2701

**EXHIBIT A** 

WILX0011 L.I.D. No. 12-95-ST Canyon Creek Road North City of Wilsonville, Oregon GRA, DEA Inc. 4-8-96 Amended 4-29-96 Parcel(s) 2 Burns-Western 516 S.E. Morrison St No. 1200 Portland, OR 97214 Clackamas County Document No. 91-47695 3S-1W-12-300 & 407

#### PARCEL 1 - Street Dedication

A parcel of land lying in the Northwest one-quarter of Section 12, Township 3 South, Range 1 West, W.M., Clackamas County, Oregon and, being a portion of those properties conveyed in the Deed to Burns-Western, recorded September 20, 1991 as Document No. 91-47695, Clackamas County Book of Records; the said parcel of land being more particularly described as follows:

That portion of said properties within a 62.00 foot wide strip, lying 31.00 feet on each side of the centerline of Canyon Creek Road North being more particularly described as follows:

Beginning at a 3" brass disk Monument marked "W&H PACIFIC CL-CL 1991" on the South line of Section 12, Township 3 South, Range 1 West W.M., said point lying South 88° 52' 36" East a distance of 1,694,84 feet from the Southwest corner of said Section 12, and said point being Station 10+00.00 Northerly for the purposes of this project; and running thence North 1° 28' 35" East 2,288.99 feet to a point of curvature; thence along the arc of a 1,900.00 foot radius curve, (the long chord of which bears North 3° 47' 15" East a distance of 153.25 feet) a distance of 153.29 feet; thence North 6° 05' 56' East a distance of 307.61 feet to a point of curvature; thence along the arc of a 3,000.00 foot radius curve, (the long chord of which bears North 4° 42' 28" East a distance of 145.68 feet) a distance of 145.70 feet; thence North 3° 18' 59" East a distance of 227.34 feet to a point of curvature; thence along the arc of a 1,800,00 foot radius curve, (the long chord of which bears North 5° 43' 54" East a distance of 151.71 feet) a distance of 151.75 feet; thence North 8° 08' 49" East a distance of 352.73 feet to a point of curvature; thence along the arc of a 1,400.00 foot radius curve, (the long chord of which bears North 4° 42' 56" East a distance of 167.58 feet) a distance of 167.68 feet; thence North 1° 17' 4" East a distance of 168.06 feet to a point of non-tangent curvature; thence along the arc of a 700.00 foot radius curve, (the long chord of which bears North 10° 28' 24" East a distance of 223.57 feet) a distance of 224.53 feet to a point of reverse curvature; thence along the arc of a 700.00 foot radius curve, (the long chord of which bears North 5° 45' 56" West a distance of 601,12 feet) a distance of 621,32 feet; thence North 31° 11' 36" West a distance of 7.26 feet to a point of curvature; thence along the arc of a 600.00 foot radius curve, (the long chord of which bears North 2° 50' 30" East a distance of 671,64 feet) a distance of 712.83 feet to a point of reverse



Burns
Page 2 of 3

curvature; thence along the arc of a 600.00 foot radius curve, (the long chord of which bears North 19° 02' 00" East a distance of 367.70 feet) a distance of 373.71 feet; thence North 1° 11' 24" East a distance of 797.31 feet to a point on the centerline of Elligsen Road, (said point being station 77+00.12 Northerly for the purposes of this project) to which bears North 88° 47' 43" West a distance of 771.31 feet from a 3/4" iron pipe with yellow plastic cap marked "WASH.CO.SURV." at the C.S. 1/16 corner of Section 1, Township 3 South Range 1 West, W.M.

TOGETHER WITH those portions of said properties lying adjacent to the above described 62.00 foot wide strip and being more particularly descried as follows:

Beginning at the point of intersection of the Easterly line of said 62.00 foot strip and the Northerly line of Wiedmann Road (50.00-foot wide); thence along said Easterly line on the arc of a 669.00 foot radius curve (the long chord of which bears North 5° 34' 05" East a distance of 44.50) a distance of 44.51 feet to a point of curvature; thence along the arc of a 40.00 foot radius curve, (the long chord of which bears South 40° 39' 43" East a distance of 59.58 feet) a distance of 67.21 feet to a point on said Northerly line; thence along said Northerly line North 88° 47' 52" West a distance of 43.15 feet to the point of beginning.

ALSO beginning at the point of intersection of the Westerly line of said 62.00 foot strip and the Northerly line of Wiedmann Road (50.00-foot wide); thence along said Westerly line on the arc of a 731.00 foot radius curve (the long chord of which bears North 4° 53' 04" East a distance of 36.51) a distance of 36.51 feet to a point of curvature; thence along the arc of a 40.00 foot radius curve, (the long chord of which bears South 48° 45' 32" West a distance of 53.99 feet) a distance of 59.26 feet to a point on said Northerly line; thence along said Northerly line South 88° 47' 52" East a distance of 37.50 feet to the point of beginning.

Bearings are based on the Oregon Coordinate System, North Zone.

The parcel of land to which this description applies contains 0.017 acres, to which this description applies contains or 750 square feet, more or less outside of existing right-of-way.

#### PARCEL 2 - Permanent Sidewalk, and Utility Facilities Easement

A parcel of land lying in the Northwest one-quarter of Section 12, Township 3 South, Range 1 West, W.M., Clackamas County, Oregon and, being a portion of those properties conveyed in the Deed to Burns-Western, recorded September 20, 1991 as Document No. 91-47695, Clackamas County Book of Records; the said parcel being two strips of land more particularly described as follows:

That portion of said properties within a 6.00 foot wide strip lying adjacent to and West of the Westerly line of the above described PARCEL 1 - Street Dedication.



Burns Page 3 of 3

TOGETHER WITH that portion of said properties lying West of the centerline of Canyon Creek Road North as described herein above and lying East of a line described as follows:

Beginning at a point lying 70.00 feet Westerly of centerline Station 57+00; thence Northerly and parallel with said centerline to a point 70.00 feet Westerly of Station 58+16.26 and the end of this line description.

AND that portion of said properties within a 6.00 foot wide strip lying adjacent to and East of the Easterly line of the described PARCEL 1 - Street Dedication.

TOGETHER WITH that portion of said properties lying East of the centerline of Canyon Creek Road North as described herein above and lying West of a line described as follows:

Beginning at a point lying 60.00 feet Easterly of centerline Station 57+25; thence Northerly and parallel with said centerline to a point 60.00 feet Easterly of Station 58+75 and the end of this line description.

The parcel of land to which this description applies contains 0.568 acres, to which this description applies contains or 24,740 square feet, more or less outside of existing right-of-way.

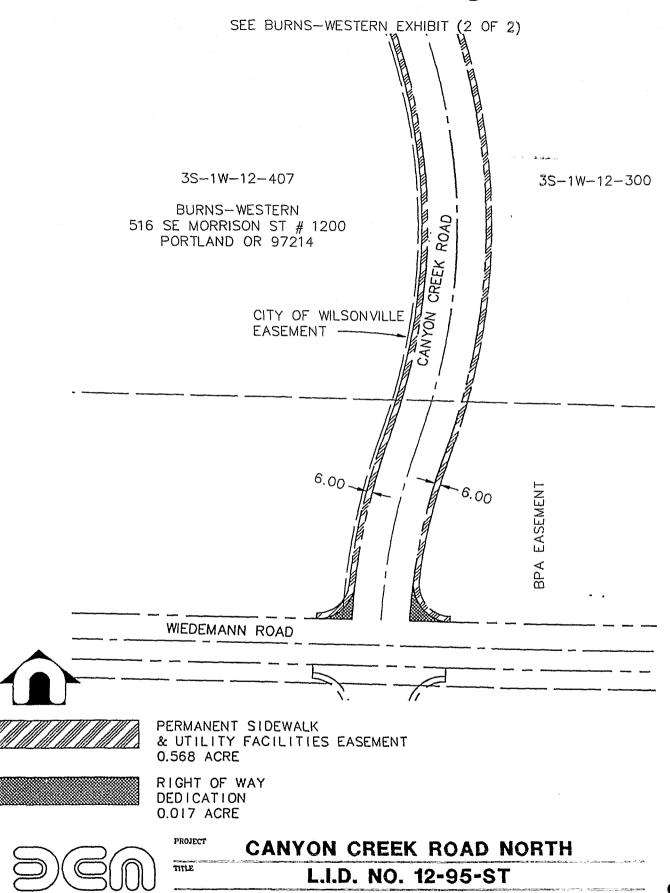
GRA, DEA Inc. 4-29-96

GRA:ljg/o:\project\w/wiix0011\burnswst.leg

REGISTERED PROFESSIONAL AND SURVEYOR

OREGON
JULY 25, 1990
GARY R. ANDERSON
2434

Renard 12/3/197



**BURNS-WESTERN EXHIBIT** 

SCALE

DESIGN BY

GRA

DRAWN BY

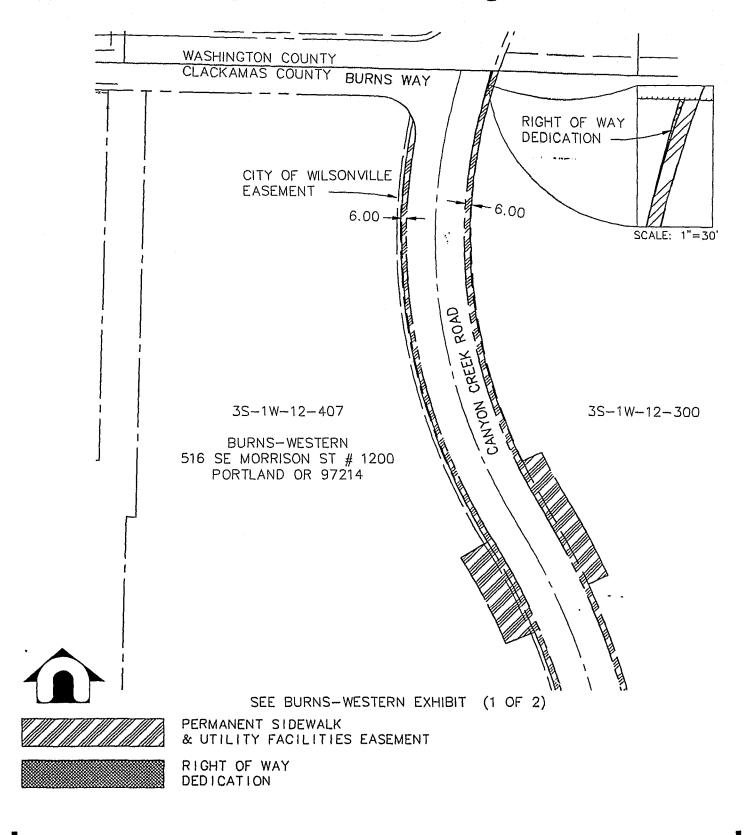
TAS

JOB NO

WILX COII

DAVID EVANS AND ASSOCIATES, INC

DEEDE, SURVEYORS, PLANNERS, LANCOCAPE ARCHITECTS BY CORNETS LYDING PORTLAND, OR 17503 (503)223-8463 1 0F 2





WILX COIL

TAS

PROJECT	CANYO	N CREE	K ROAD	NORTH
TITLE	L	I.D. NO.	12-95-S	
350			ERN EXH	IBIT
JOB NO.	DRAWN BY	DESIGN BY	SCALE	DATE

GRA

1" = 100"

2 OF 2

5-01-96

# SIDEWALK & PUBLIC UTILITY EASEMENT Grantor - Corporation

KNOW ALL MEN BY THESE PRESENTS, that <u>BURNS-WESTERN</u>, hereinafter referred to as "Grantor", for the consideration hereinafter stated, does forever donate and grant unto the CITY OF WILSONVILLE, a municipal corporation, hereinafter referred to as "Grantee", a permanent right-of-way and easement over and along the full width and length of the premises described as follows, to-wit:

- 1. Legal description is set forth in PARCEL 2 OF EXHIBIT "A" attached hereto, and incorporated by reference herein.
- 2. A map of the above legal description is also set forth in EXHIBIT "A" and incorporated by reference herein.

together with a temporary working easement as follows: None.

The temporary working easement shall be effective only for and during the time of the initial construction and laying of the pipeline hereinafter described.

The true and actual consideration paid for this transfer, stated in terms of dollars, is \$ 0.

\*However, the actual consideration consists of or includes other property or value given or promised which is the whole consideration.

In the event the permanent right-of-way and easement shall no longer serve a public purpose, it shall revert back to the Grantor(s), his/her/their heirs, successors and/or assigns; and

TO HAVE AND TO HOLD the above described permanent right-of-way and easement unto said Grantee in accordance with the conditions and covenants as follows:

- 1. The Grantee, thorough its officers, employees and agents, shall have the right to enter upon said lands in such a manner and at such times from this date as may be reasonably necessary for the purpose of constructing, building, patrolling, replacing and maintaining thereon a sidewalk and public utilities easement along said right-of-way for the conveyance of pedestrian, power, electric, natural gas, telephone or cable, including such renewals, repairs, replacements and removals as may be from time to time required. Said right shall be perpetual for so long as Grantee shall operate or cause to be operated a sidewalk and a public utility for said purposes as herein provided.
- 2. Immediately after any construction or repair of said sidewalk and public utilities easement the surface of the ground shall be restored equal to its original condition so that the Grantor and its successors and/or assigns shall have the free and unobstructed use thereof, subject to rights of Grantee herein provided.

After recording, return to:
CITY RECORDER
CITY OF WILSONVILLE
30000 SW TOWN CENTER LOOP, E.
WILSONVILLE OR 97070

- 3. Grantee will make no unreasonable interference with such use of the surface of said land by Grantor and its successors and/or assigns.<sup>1</sup>
- 4. Grantor and its successors and/or assigns will not be responsible for damage by others to said sidewalk and public utilities.
- 5. Grantee will indemnify and hold harmless the Grantor, its successors and/or assigns from claims or injury to person or property as a result of the negligence of the Grantee, its agents or employees in the construction, operation or maintenance of said easement for sidewalk and public utilities.

THIS INSTRUMENT WILL NOT ALLOW USE OF THE PROPERTY DESCRIBED IN THIS INSTRUMENT IN VIOLATION OF APPLICABLE LAND USE LAWS AND REGULATIONS. BEFORE SIGNING OR ACCEPTING THIS INSTRUMENT, THE PERSON ACQUIRING FEE TITLE TO THE PROPERTY SHOULD CHECK WITH THE APPROPRIATE CITY OR COUNTY PLANNING DEPARTMENT TO VERIFY APPROVED USES AND TO DETERMINE ANY LOSS ON LAWSUITS AGAINST FARMING OR FOREST PRACTICES AS DEFINED IN ORS 30.930.

APPROVED AS TO FORM	
this day of19	
Michael E. Kohlhoff, City Attorney City of Wilsonville, Oregon	
APPROVED AS TO LEGAL DESCRIPTION	N. (Quanting)
this day of19	
Mike Stone, P.E., City Engineer City of Wilsonville, Oregon	
ACCEPTED on behalf of the City of Wilsonville, Oregon	
this day of19	
Gerald A. Krummel, Mayor	
ATTESTED TO:	
Sandra C. King, City Recorder Date:	



## DAVID EVANS AND ASSOCIATES, INC.



2828 SW Corbett Avenue

Portland, Oregon 97201

Tel: 503.223.6663

Fax: 503.223.2701

EXHIBIT A

WILX0011 L.I.D. No. 12-95-ST Canyon Creek Road North City of Wilsonville, Oregon GRA, DEA Inc. 4-8-96 Amended 4-29-96 Parcel(s) 2 Burns-Western 516 S.E. Morrison St No. 1200 Portland, OR 97214 Clackamas County Document No. 91-47695 3S-1W-12-300 & 407

#### PARCEL 1 - Street Dedication

A parcel of land lying in the Northwest one-quarter of Section 12, Township 3 South, Range 1 West, W.M., Clackamas County, Oregon and, being a portion of those properties conveyed in the Deed to Burns-Western, recorded September 20, 1991 as Document No. 91-47695, Clackamas County Book of Records; the said parcel of land being more particularly described as follows:

That portion of said properties within a 62.00 foot wide strip, lying 31.00 feet on each side of the centerline of Canyon Creek Road North being more particularly described as follows:

Beginning at a 3" brass disk Monument marked "W&H PACIFIC CL-CL 1991" on the South line of Section 12, Township 3 South, Range 1 West W.M., said point lying South 88° 52' 36" East a distance of 1,694.84 feet from the Southwest corner of said Section 12, and said point being Station 10+00.00 Northerly for the purposes of this project; and running thence North 1° 28' 35" East 2,288,99 feet to a point of curvature; thence along the arc of a 1,900.00 foot radius curve, (the long chord of which bears North 3° 47' 15" East a distance of 153.25 feet) a distance of 153.29 feet; thence North 6° 05' 56" East a distance of 307.61 feet to a point of curvature; thence along the arc of a 3,000.00 foot radius curve, (the long chord of which bears North 4° 42' 28" East a distance of 145.68 feet) a distance of 145.70 feet; thence North 3° 18' 59" East a distance of 227.34 feet to a point of curvature; thence along the arc of a 1,800.00 foot radius curve, (the long chord of which bears North 5° 43' 54" East a distance of 151,71 feet) a distance of 151.75 feet; thence North 8° 08' 49" East a distance of 352.73 feet to a point of curvature; thence along the arc of a 1,400.00 foot radius curve, (the long chord of which bears North 4° 42' 56" East a distance of 167.58 feet) a distance of 167.68 feet; thence North 1° 17' 4" East a distance of 168.06 feet to a point of non-tangent curvature; thence along the arc of a 700.00 foot radius curve, (the long chord of which bears North 10° 28' 24" East a distance of 223.57 feet) a distance of 224.53 feet to a point of reverse curvature; thence along the arc of a 700.00 foot radius curve, (the long chord of which bears North 5° 45' 56" West a distance of 601,12 feet) a distance of 621,32 feet; thence North 31° 11' 36" West a distance of 7.26 feet to a point of curvature; thence along the arc of a 600.00 foot radius curve, (the long chord of which bears North 2° 50' 30" East a distance of 671.64 feet) a distance of 712.83 feet to a point of reverse



Burns Page 2 of 3

curvature; thence along the arc of a 600.00 foot radius curve, (the long chord of which bears North 19° 02' 00" East a distance of 367.70 feet) a distance of 373.71 feet; thence North 1° 11' 24" East a distance of 797.31 feet to a point on the centerline of Elligsen Road, (said point being station 77+00.12 Northerly for the purposes of this project) to which bears North 88° 47' 43" West a distance of 771.31 feet from a 3/4" iron pipe with yellow plastic cap marked "WASH.CO.SURV." at the C.S. 1/16 corner of Section 1, Township 3 South Range 1 West, W.M.

TOGETHER WITH those portions of said properties lying adjacent to the above described 62.00 foot wide strip and being more particularly descried as follows:

Beginning at the point of intersection of the Easterly line of said 62.00 foot strip and the Northerly line of Wiedmann Road (50.00-foot wide); thence along said Easterly line on the arc of a 669.00 foot radius curve (the long chord of which bears North 5° 34' 05" East a distance of 44.50) a distance of 44.51 feet to a point of curvature; thence along the arc of a 40.00 foot radius curve, (the long chord of which bears South 40° 39' 43" East a distance of 59.58 feet) a distance of 67.21 feet to a point on said Northerly line; thence along said Northerly line North 88° 47' 52" West a distance of 43.15 feet to the point of beginning.

ALSO beginning at the point of intersection of the Westerly line of said 62.00 foot strip and the Northerly line of Wiedmann Road (50.00-foot wide); thence along said Westerly line on the arc of a 731.00 foot radius curve (the long chord of which bears North 4° 53' 04" East a distance of 36.51) a distance of 36.51 feet to a point of curvature; thence along the arc of a 40.00 foot radius curve, (the long chord of which bears South 48° 45' 32" West a distance of 53.99 feet) a distance of 59.26 feet to a point on said Northerly line; thence along said Northerly line South 88° 47' 52" East a distance of 37.50 feet to the point of beginning.

Bearings are based on the Oregon Coordinate System, North Zone.

The parcel of land to which this description applies contains 0.017 acres, to which this description applies contains or 750 square feet, more or less outside of existing right-of-way.

### PARCEL 2 - Permanent Sidewalk, and Utility Facilities Easement

A parcel of land lying in the Northwest one-quarter of Section 12, Township 3 South, Range 1 West, W.M., Clackamas County, Oregon and, being a portion of those properties conveyed in the Deed to Burns-Western, recorded September 20, 1991 as Document No. 91-47695, Clackamas County Book of Records; the said parcel being two strips of land more particularly described as follows:

That portion of said properties within a 6.00 foot wide strip lying adjacent to and West of the Westerly line of the above described PARCEL 1 - Street Dedication.



Burns Page 3 of 3

TOGETHER WITH that portion of said properties lying West of the centerline of Canyon Creek Road North as described herein above and lying East of a line described as follows:

Beginning at a point lying 70.00 feet Westerly of centerline Station 57+00; thence Northerly and parallel with said centerline to a point 70.00 feet Westerly of Station 58+16.26 and the end of this line description.

AND that portion of said properties within a 6.00 foot wide strip lying adjacent to and East of the Easterly line of the described PARCEL 1 - Street Dedication.

TOGETHER WITH that portion of said properties lying East of the centerline of Canyon Creek Road North as described herein above and lying West of a line described as follows:

Beginning at a point lying 60.00 feet Easterly of centerline Station 57+25; thence Northerly and parallel with said centerline to a point 60.00 feet Easterly of Station 58+75 and the end of this line description.

The parcel of land to which this description applies contains 0.568 acres, to which this description applies contains or 24,740 square feet, more or less outside of existing right-of-way.

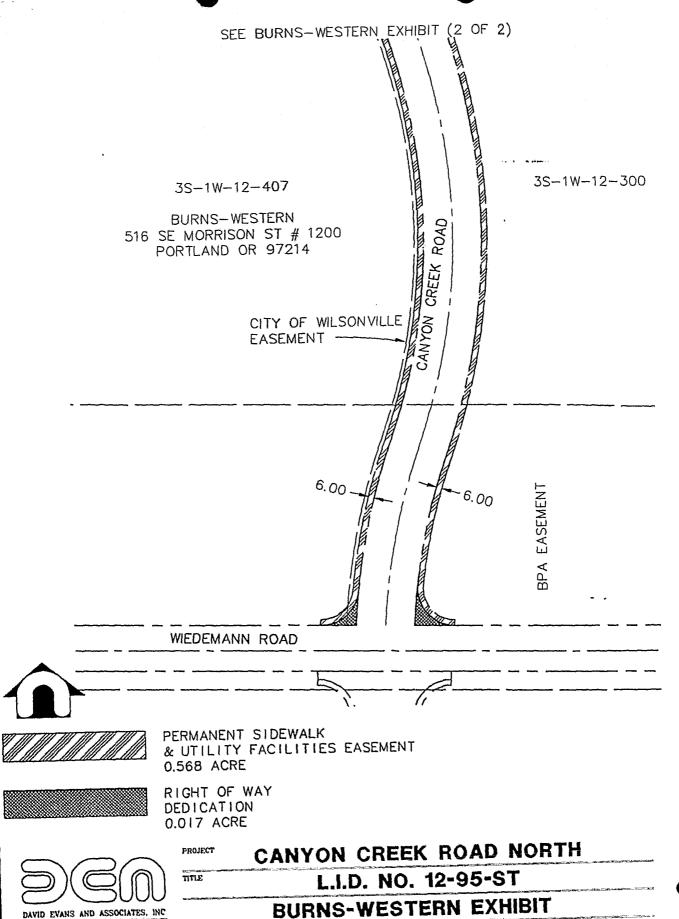
GRA, DEA Inc. 4-29-96

GRA:liglo:/project/w/wilx0011/burnswst.leg

REGISTERED PROFESSIONAL LAND SURVEYOR

OREGON
JULY 25, 1990
GARY R. ANDERSON
2434

Renewd 12/3/197



DESIGN BY

GRA

DRAWN BY

TAS

JOD NO

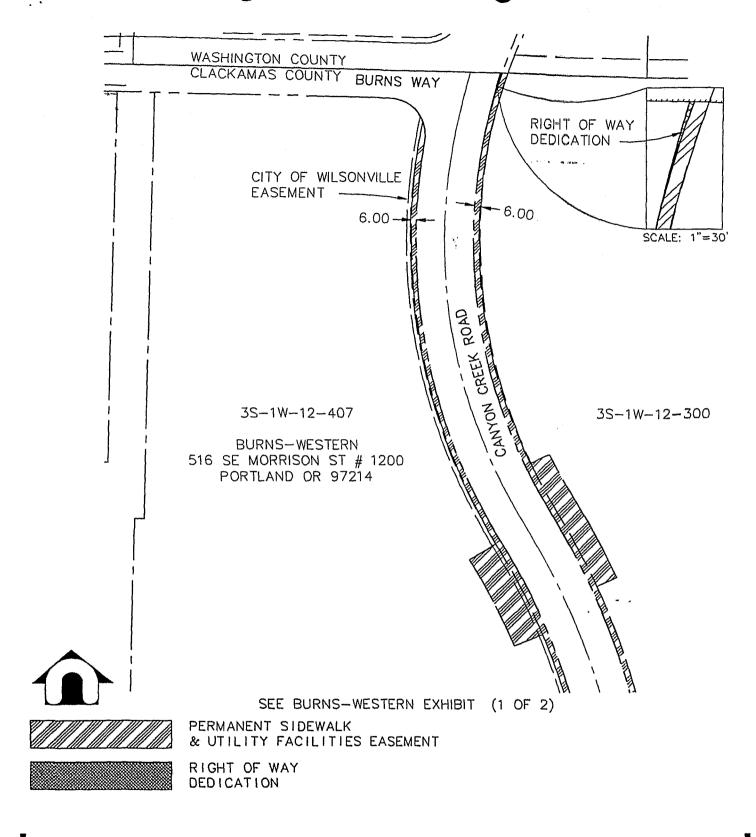
WILX OOII

DAVID EVANS AND ASSOCIATES, INC DIGGETTE, SERVITORS, PLANETS, LARGELINE INCHIEST

OF 2

5-01-96

P . 100





CANYON CREEK ROAD NORTH

L.I.D. NO. 12-95-ST

BURNS-WESTERN EXHIBIT

JOB NO DRAWN BY DESIGN BY SCALE DATE

WILX COIL TAS GRA In # 100' 5-01-36

2 OF 2