RESOLUTION NO. 1255

A RESOLUTION AUTHORIZING THE CITY OF WILSONVILLE TO NEGOTIATE AND ACQUIRE LAND FOR THE CONSTRUCTION OF THE PUBLIC IMPROVEMENTS ASSOCIATED WITH LOCAL IMPROVEMENT DISTRICT NO. 12-95-ST, CANYON CREEK ROAD NORTH

WHEREAS, under and by virtue of the laws of the State of Oregon and under its charter, the City of Wilsonville is duly authorized and empowered to construct, operate, maintain, reconstruct and repair the street, water, sanitary sewer, and storm drain systems public improvements within the City and to provide rights-of-way and easements for such public utilities; and

WHEREAS, in order to carry out its public purpose in providing for the aforementioned public improvements for its street, water, sanitary sewer and storm drain systems as defined herein, the City may acquire such real property as may be deemed necessary and proper for such public purpose; and

WHEREAS, the City of Wilsonville is lawfully empowered to construct certain planned public improvements projects, and to acquire land necessary and proper for such public purposes and to do so in conjunction with the City of Wilsonville's Master Utility Plans and LID #12-95-ST; and

WHEREAS, the public improvements associated with LID #12-95-ST are duly authorized City Projects to be financed through LID #12-95-ST; and

WHEREAS, Resolution No. 1252 approved LID No. 12 street and sanitary sewer design corridors; and

WHEREAS, in comparing the cost amounts and location for the aforementioned construction and the right-of-way/easements along with the existing and proposed uses of the subject properties the alternatives presented herein reflects the least amount of right-of-way, easements, private injury, and construction costs, given the present mix of developable properties with undeveloped properties needed to ensure safe, efficient, and adequate public improvements; therefore, this project is planned and located in a manner which will be the most compatible with the greatest public good and the least private injury.

NOW, THEREFORE, THE CITY OF WILSONVILLE CITY COUNCIL RESOLVES AS FOLLOWS:

1. There is needed and required for the public purpose of providing public improvements for the residents of the City of Wilsonville acquisition of properties indicated on the attached Exhibits "A" through "J" and by this reference made a part hereof.

- 2. The real property is required for the aforementioned public improvements and the improvements have been planned and located in a manner most compatible with the greatest public good and the least private injury.
- 3. The City and its attorneys are authorized and directed to attempt to agree with the owners of the real property herein described as to the compensation to be paid for the appropriation of the property and in the event that an agreement cannot be reached, then to commence and prosecute to final determination such condemnation proceeding as may be deemed necessary to acquire the real property.
- 4. Upon trial of an action of condemnation, the attorneys for the City are authorized to make such stipulation, agreement or admission as in their judgment may be in the best interests of the city.

ADOPTED by the City Council of the City of Wilsonville at a regular meeting thereof this 4th day of March, 1996 and filed with the Wilsonville City Recorder this date.

Send A.K.

GERALD A. KRUMMEL, Mayor

ATTEST:

tando C.Ke

SANDRA C. KING, City Recorder

SUMMARY OF Votes:

Mayor Krummel	<u>Yes</u>
Councilor Lehan	_Yes
Councilor Hawkins	_Yes
Councilor Leahy	<u>Yes</u>
Councilor Leo	Yes

PAGE 2 OF 2

EXHIBIT A

Page 1 of 2

WILX0011 L.I.D. No. 12-95-ST Canyon Creek Road North City of Wilsonville, Oregon GRA, DEA Inc. 2-26-96 Parcel(s) 2 Timm, Michael A. & Beth E. 7400 S.W. Boeckman Rd. Wilsonville, OR 97070 Clackamas County Document No. 85-39909 3S-1W-13A-1700

DEN

PARCEL 1 - Permanent Utility Facilities Easement

A parcel of land lying in the Northeast one-quarter of Section 13, Township 3 South, Range 1 West, W.M., Clackamas County, Oregon and, being a portion of that property conveyed in the Deed to Michael A. Timm and Beth E. Timm, recorded November 1, 1985 as Document No. 85-39909, Clackamas County Book of Records; the said parcel being that portion of said property within a 20 foot wide strip, lying 10 feet on each side of the facility, the center line of which is more particularly described as follows:

Beginning at a point South 88° 52' 36" East, a distance of 2,632.47 feet along the North line of said Section 13, and South 715.52 feet from the Northwest corner of said Section 13: thence North 13° 54' 09" East a distance of 108.60 feet; thence North 08° 42' 11" West a distance of 33.67 feet; thence North 11° 37' 19" West a distance of 75.13 feet; thence North 30° 39' 21" West a distance of 130.99 feet; thence North 14° 18' 26" West a distance of 179.32 feet; thence North 23° 33' 44" West a distance of 163.91 feet; thence North 88° 15' 11" West a distance of 99.74 feet; thence North 77° 02' 40" West a distance of 55.32 feet; thence North 27° 43' 59" West a distance of 96.71 feet; thence North 22° 05' 53" West a distance of 131.12 feet; thence North 55° 53' 07" West a distance of 57.53 feet; thence North 21° 55' 41" East a distance of 79.00 feet; thence North 37° 00' 53" West a distance of 115.42 feet; thence North 16° 10' 08" West a distance of 191.55 feet; thence North 50° 52' 06" West a distance of 54.21 feet; thence North 14° 36' 06" East a distance of 74.96; thence North 05° 39' 03" West a distance of 155.14 feet; thence North 20° 34' 51" West a distance of 88.19 feet; thence North 02° 05' 34" East a distance of 199.12 feet; thence North 23° 21' 52" East a distance of 194.67 feet; thence North 07° 44' 07" East a distance of 195.18 feet; thence North 80° 26' 05" West a distance of 255.73 feet; thence North 07° 00' 05" East a distance of 105.23 feet; thence North 59° 21' 37" East a distance of 200,09 feet to a point which bears South 88°. 52' 36" East a distance of 2,046.83 feet and North 1,689.88 feet from the Northwest corner of said Section 13.

Bearings are based on the Oregon Coordinate System, North Zone.

The parcel of land to which this description applies contains 0.101 acres, or 4,380 square feet, more or less.

PARCEL 2 - Temporary Construction Easement

A parcel of land lying in the Northeast one-quarter of Section 13, Township 3 South, Range 1 West, W.M., Clackamas County, Oregon and, being a portion of that property conveyed in the Deed to Michael A. Timm and Beth E. Timm, recorded November 1, 1985 as Document No. 85-39909, Clackamas County Book of Records; the said parcel being that portion of said property within a 60 foot wide strip, lying 30 feet on each side of the facility, the centerline of which is described above in PARCEL 1.

EXCEPTING THEREFROM all that portion described above as PARCEL 1.

Bearings are based on the Oregon Coordinate System, North Zone.

The parcel of land to which this description applies contains 0.155 acres, or 6,750 square feet, more or less.

GRA, DEA Inc. 2-26-96

GRA:kyglo:\project\w\wilx0011\timm.leg

REGISTERED PROFESSIONAL AND SURVEYOR OREGON JULY 25, 1990 GARY R. ANDERSON 2434 Ronewal 12/31/97

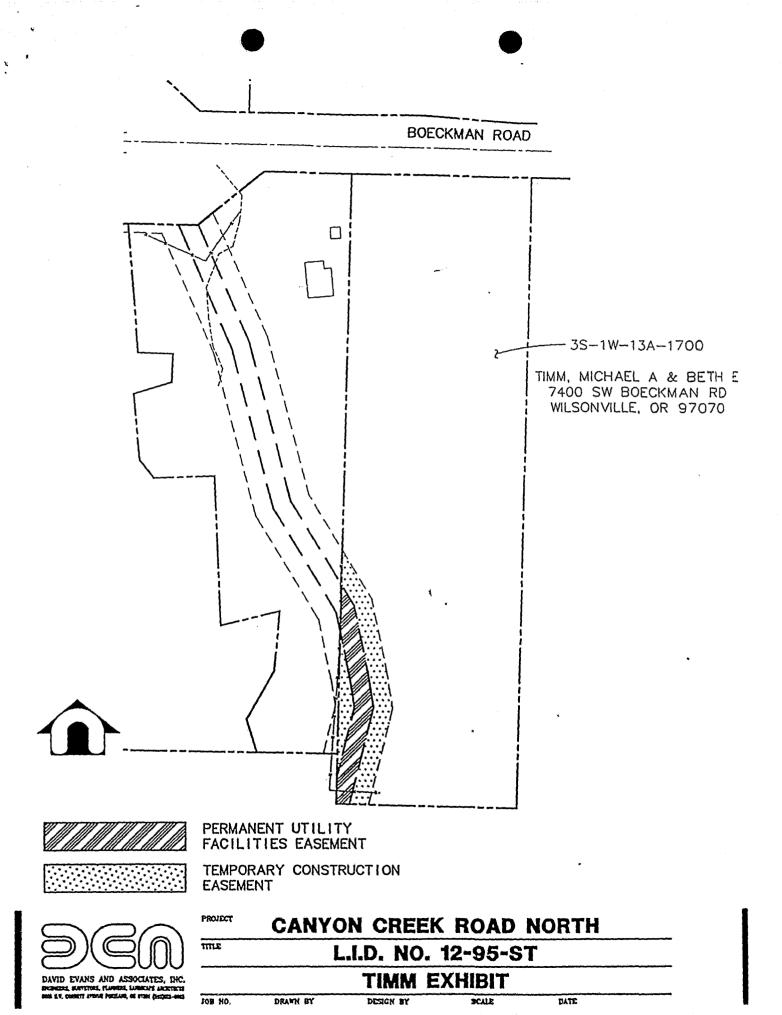


EXHIBIT B

Page 1 of 2

WILX0011 L.I.D. No. 12-95-ST Canyon Creek Road North City of Wilsonville, Oregon GRA, DEA Inc. 2-26-96 Parcel(s) 2 Campbell, Joyce M. & Robert S. 7550 S.W. Boeckman Rd. Wilsonville, OR 97070 Clackamas County Document No. 93-40046 3S-1W-13B-100

2/S(I)

PARCEL 1 - Permanent Utility Facilities Easement

A parcel of land lying in the Northwest one-quarter of Section 13, Township 3 South, Range 1 West, W.M., Clackamas County, Oregon and, being a portion of that property conveyed in the Deed to Joyce M. Campbell and Robert S. Campbell, recorded June 10, 1993 as Document No. 93-40046, Clackamas County Book of Records; the said parcel being that portion of said property within a 20 foot wide strip, lying 10 feet on each side of the facility, the center line of which is more particularly described as follows:

Beginning at a point South 88° 52' 36" East a distance of 2,632.47 feet along the North line of said Section 13, and South 715.52 feet from the Northwest corner of said Section 13; thence North 13° 54' 09" East a distance of 108.60 feet; thence North 08° 42' 11" West a distance of 33.67 feet; thence North 11° 37' 19" West a distance of 75.13 feet; thence North 30° 39' 21" West a distance of 130.99 feet; thence North 14° 18' 26" West a distance of 179.32 feet; thence North 23° 33' 44" West a distance of 163.91 feet; thence North 88° 15' 11" West a distance of 99.74 feet; thence North 77° 02' 40" West a distance of 55.32 feet; thence North 27° 43' 59" West a distance of 96.71 feet; thence North 22° 05' 53" West a distance of 131.12 feet; thence North 55° 53' 07" West a distance of 57.53 feet; thence North 21° 55' 41" East a distance of 79.00 feet; thence North 37° 00' 53" West a distance of 115.42 feet; thence North 16° 10' 08" West a distance of 191.55 feet; thence North 50° 52' 06" West a distance of 54.21 feet; thence North 14° 36' 06" East a distance of 74.96; thence North 05° 39' 03" West a distance of 155.14 feet; thence North 20° 34' 51" West a distance of 88.19 feet; thence North 02° 05' 34" East a distance of 199.12 feet; thence North 23° 21' 52" East, a distance of 194.67 feet; thence North 07° 44' 07" East a distance of 195.18 feet; thence North 80° 26' 05" West a distance of 255.73 feet; thence North 07° 00' 05" East a distance of 105.23 feet; thence North 59° 21' 37" East a distance of 200.09 feet to a point which bears South 88°. 52' 36" East, a distance of 2,046.83 feet and North 1,689.88 feet from the Northwest corner of said Section 13.



Bearings are based on the Oregon Coordinate System, North Zone.

The parcel of land to which this description applies contains 0.205 acres, or 8,910 square feet, more or less.

PARCEL 2 - Temporary Construction Easement

A parcel of land lying in the Northwest one-quarter of Section 13, Township 3 South, Range 1 West, W.M., Clackamas County, Oregon and, being a portion of that property conveyed in the Deed to Joyce M. Campbell and Robert S. Campbell, recorded June 10, 1993 as Document No. 93-40046, Clackamas County Book of Records; the said parcel of land being that portion of said property within a 60 foot wide strip, lying 30 feet on each side of the facility the centerline of which is described above in PARCEL 1.

EXCEPTING THEREFROM all that portion described above as PARCEL 1.

Bearings are based on the Oregon Coordinate System, North Zone.

The parcel of land to which this description applies contains 0.446 acres, or 19,440 square feet, more or less.

GRA, DEA Inc. 2-26-96

GRA:kyglo:\project\w\wilx0011\campbell.leg

REGISTERED PROFESSIONAL LAND SURVEYOR OREGON JULY 25, 1990 GARY R. ANDERSON 2434 Renewal 12/31/97



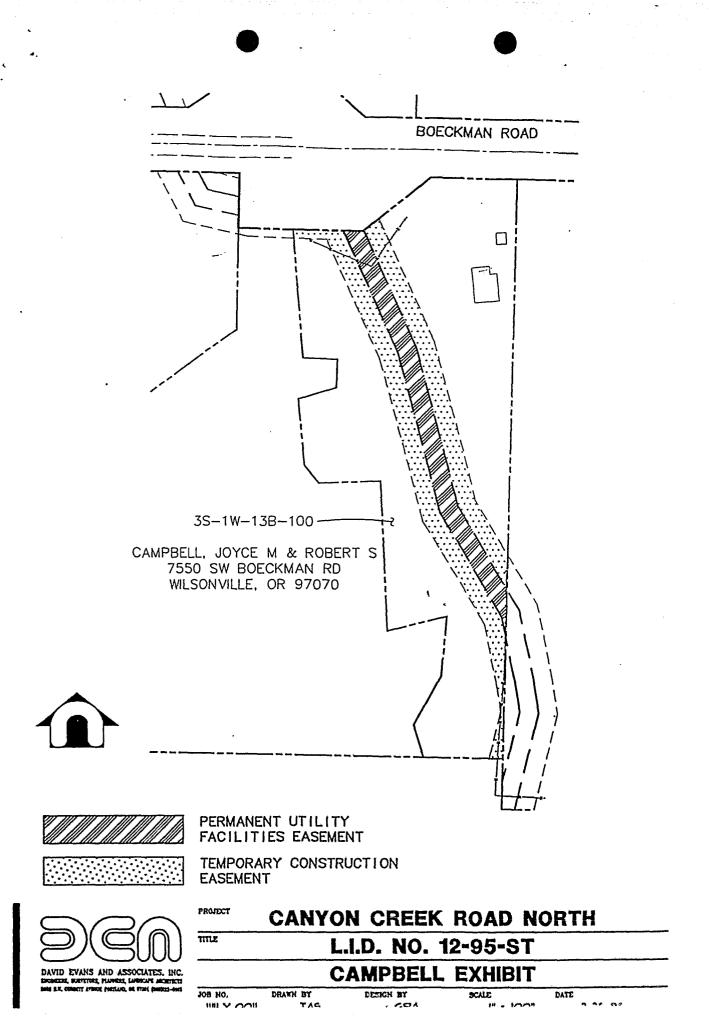


EXHIBIT C

Page 1 of 2

WILX0011 L.I.D. No. 12-95-ST Canyon Creek Road North City of Wilsonville, Oregon GRA, DEA Inc. 2-26-96 Parcel(s) 2⁻ McGary, Alice A. 1345 Overlook Avenue N.W. Salem, OR 97304 Clackamas County Document No. 91-40085 3S-1W-13B-200

$\mathcal{D}(\mathcal{C}(\mathcal{D}))$

PARCEL 1 - Permanent Utility Facilities Easement

A parcel of land lying in the Northwest one-quarter of Section 13, Township 3 South, Range 1 West, W.M., Clackamas County, Oregon and, being a portion of that property conveyed in the Deed to Alice A. McGary, recorded July 1, 1991 as Document No. 91-40085, Clackamas County Book of Records; the said parcel being that portion of said property within a 20 foot wide strip, lying 10 feet on each side of the facility, the center line of which is more particularly described as follows:

Beginning at a point South 88° 52' 36" East, a distance of 2,632.47 feet along the North line of said Section 13, and South 715.52 feet from the Northwest corner of said Section 13; thence North 13° 54' 09" East a distance of 108.60 feet; thence North 08° 42' 11" West a distance of 33.67 feet; thence North 11° 37' 19" West a distance of 75.13 feet; thence North 30° 39' 21" West a distance of 130.99 feet; thence North 14° 18' 26" West a distance of 179.32 feet; thence North 23° 33' 44" West a distance of 163.91 feet; thence North 88° 15' 11" West a distance of 99.74 feet; thence North 77° 02' 40" West a distance of 55.32 feet; thence North 27° 43' 59" West a distance of 96.71 feet; thence North 22° 05' 53" West a distance of 131.12 feet; thence North 55° 53' 07" West a distance of 57.53 feet; thence North 21° 55' 41" East a distance of 79.00 feet; thence North 37° 00' 53" West a distance of 115.42 feet; thence North 16° 10' 08" West a distance of 191.55 feet; thence North 50° 52' 06" West a distance of 54.21 feet; thence North 14° 36' 06" East a distance of 74.96; thence North 05° 39' 03" West a distance of 155.14 feet; thence North 20° 34' 51" West a distance of 88.19 feet; thence North 02° 05' 34" East a distance of 199.12 feet; thence North 23° 21' 52" East a distance of 194.67 feet; thence North 07° 44' 07" East a distance of 195.18 feet; thence North 80° 26' 05" West a distance of 255.73 feet; thence North 07° 00' 05" East a distance of 105.23 feet: thence North 59° 21' 37" East a distance of 200.09 feet to a point which bears South 88° 52' 36" East a distance of 2,046.83 feet and North 1,689.88 feet from the Northwest corner of said Section 13.





McGary Page 2 of 2

Bearings are based on the Oregon Coordinate System, North Zone.

The parcel of land to which this description applies contains 0.033 acres, or 1,455 square feet, more or less.

PARCEL 2 - Temporary Construction Easement

A parcel of land lying in the Northwest one-quarter of Section 13, Township 3 South, Range 1 West, W.M., Clackamas County, Oregon and, being a portion of that property conveyed in the Deed to Alice A. McGary, recorded July 1, 1991 as Document No. 91-40085, Clackamas County Book of Records; the said parcel being that portion of said property within a 60 foot wide strip, lying 30 feet on each side of the facility, the centerline of which is described above in PARCEL 1.

EXCEPTING THEREFROM all that portion described above as PARCEL 1.

Bearings are based on the Oregon Coordinate System, North Zone.

The parcel of land to which this description applies contains 0.067 acres, or 2,905 square feet, more or less.

GRA, DEA Inc. 2-26-96

GRA:kyg\o:\project\w\wilx0011\mcgary.leg

REGISTERED PROFESSIONAL AND SURVEYOR OREGON JULY 25, 1990 GARY R. ANDERSON 2434 Renewal 12/31/97

DAVID EVANS AND ASSOCIATES, INC. A PROFESSIONAL SERVICES CONSULTING FIRM

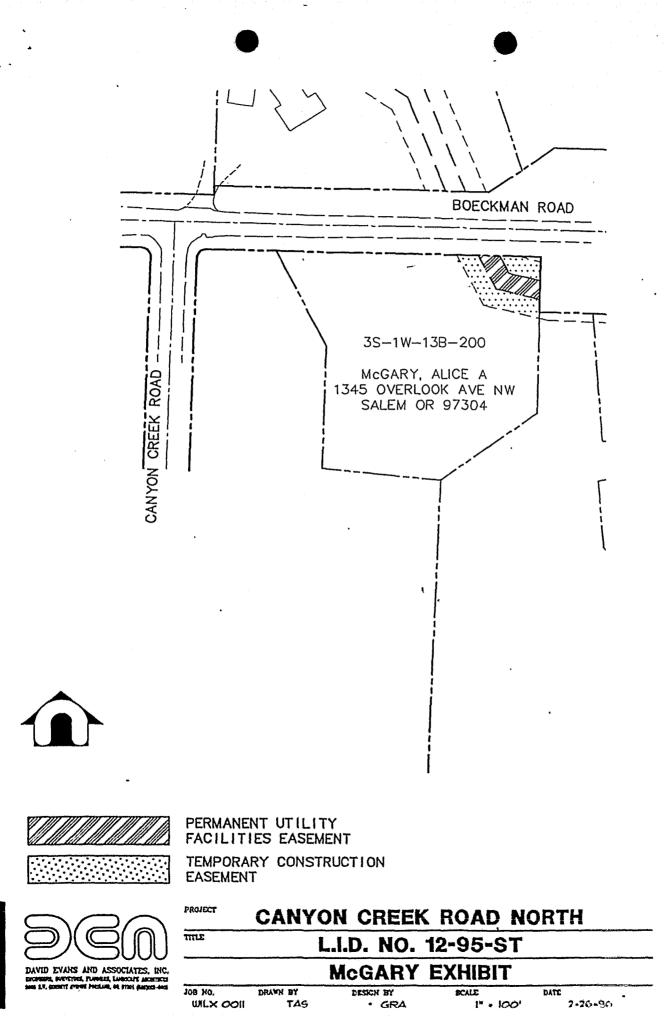


EXHIBIT D

Page 1 of 2

WILX0011 L.I.D. No. 12-95-ST Canyon Creek Road North City of Wilsonville, Oregon GRA, DEA Inc. 2-26-96 Parcel(s) 2 Grossmann, John R. 12140 S.W. Riverview Ln. Wilsonville, OR 97070 Clackamas County Document No. 78-40768 3S-1W-12D-3300

PARCEL 1 - Permanent Utility Facilities Easement

A parcel of land lying in the Southwest one-quarter of Section 12, Township 3 South, Range 1 West, W.M., Clackamas County, Oregon and, being a portion of that property conveyed in the Deed to John R. Grossmann, recorded September 21, 1978 as Document No. 78-40768, Clackamas County Book of Records; the said parcel being that portion of said property within a 20 foot wide strip, lying 10 feet on each side of the facility, the center line of which is more particularly described as follows:

Beginning at a point South 88° 52' 36" East, a distance of 2,632.47 feet along the South line of said Section 12, and South 715.52 feet from the Southwest corner of said Section 12; thence North 13° 54' 09" East a distance of 108.60 feet; thence North 08° 42' 11" West a distance of 33.67 feet; thence North 11° 37' 19" West a distance of 75.13 feet; thence North 30° 39' 21" West a distance of 130.99 feet; thence North 14° 18' 26" West a distance of 179.32 feet; thence North 23° 33' 44" West a distance of 163.91 feet; thence North 88° 15' 11" West a distance of 99.74 feet; thence North 77° 02' 40" West a distance of 55.32 feet; thence North 27° 43' 59" West a distance of 96.71 feet; thence North 22° 05' 53" West a distance of 131.12 feet; thence North 55° 53' 07" West a distance of 57.53 feet; thence North 21° 55' 41" East a distance of 79.00 feet; thence North 37° 00' 53" West a distance of 115.42 feet; thence North 16° 10' 08" West a distance of 191.55 feet; thence North 50° 52' 06" West a distance of 54.21 feet; thence North 14° 36' 06" East a distance of 74.96; thence North 05° 39' 03" West a distance of 155.14 feet; thence North 20° 34' 51" West a distance of 88.19 feet; thence North 02° 05' 34" East a distance of 199.12 feet; thence North 23° 21' 52" East a distance of 194.67 feet; thence North 07° 44' 07" East a distance of 195.18 feet; thence North 80° 26' 05" West a distance of 255.73 feet; thence North 07° 00' 05" East a distance of 105.23 feet; thence North 59° 21' 37" East a distance of 200.09 feet to a point which bears South 88° 52' 36" East a distance of 2,046.83 feet and North 1,689.88 feet from the Southwest corner of said Section 12.



Bearings are based on the Oregon Coordinate System, North Zone.

The parcel of land to which this description applies contains 0.237 acres, or 10,310 square feet, more or less.

PARCEL 2 - Temporary Construction Easement

A parcel of land lying in the Southwest one-quarter of Section 12, Township 3 South, Range 1 West, W.M., Clackamas County, Oregon and, being a portion of that property conveyed in the Deed to John R. Grossmann, recorded September 21, 1978 as Document No. 78-40768, Clackamas County Book of Records; the said parcel being that portion of said property within a 60 foot wide strip, lying 30 feet on each side of the facility, the centerline of which is described above in PARCEL 1.

EXCEPTING THEREFROM all that portion described above as PARCEL 1.

Bearings are based on the Oregon Coordinate System, North Zone.

The parcel of land to which this description applies contains 0.473 acres, or 20,605 square feet, more or less.

GRA, DEA Inc. 2-26-96

GRA:kyglo:\project\w\wilx0011\grossman.leg

REGISTERED PROFESSIONAL AND SURVEYOR OREGON JULY 25, 1990 GARY R. ANDERSON 2434 Renewel 12/31/97



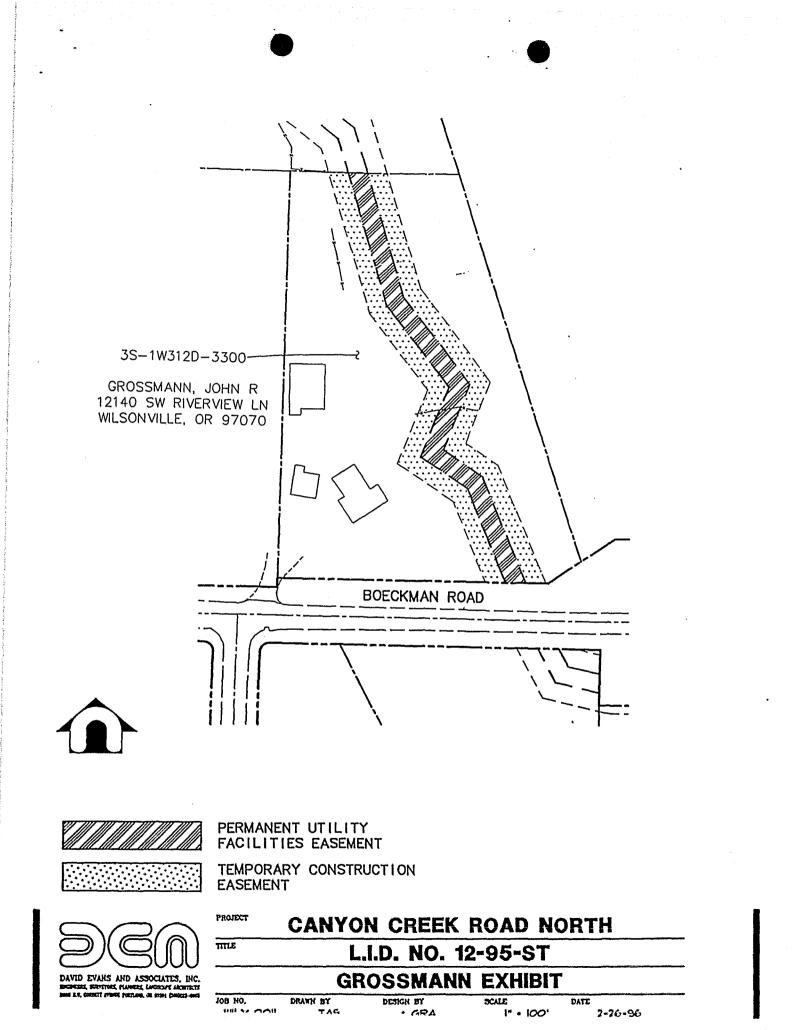


EXHIBIT E

Page 1 of 2

WILX0011 L.I.D. No. 12-95-ST Canyon Creek Road North City of Wilsonville, Oregon GRA, DEA Inc. 2-26-96 Parcel(s) 2 Hemstreet, Nancy Maves, Trustee & Maves, Stanley S. 10902 S.E. 23rd St. Wilsonville, OR 97070 Clackamas County Document No. 93-18382 3S-1W-12D-3100

PARCEL 1 - Permanent Utility Facilities Easement

A parcel of land lying in the Southwest one-quarter of Section 12, Township 3 South, Range 1 West, W.M., Clackamas County, Oregon and, being a portion of that property conveyed as Parcel I in the Deed to Nancy Maves Hemstreet, recorded March 22, 1993 as Document No. 93-18382, Clackamas County Book of Records; the said parcel being that portion of said property within a 20 foot wide strip, lying 10 feet on each side of the facility, the center line of which is more particularly described as follows:

Beginning at a point South 88° 52' 36" East, a distance of 2,632.47 feet along the South line of said Section 12, and South 715.52 feet from the Southwest corner of said Section 12; thence North 13° 54' 09" East a distance of 108.60 feet: thence North 08° 42' 11" West a distance of 33.67 feet; thence North 11° 37' 19" West a distance of 75.13 feet; thence North 30° 39' 21" West a distance of 130.99 feet; thence North 14° 18' 26" West a distance of 179.32 feet; thence North 23° 33' 44" West a distance of 163.91 feet; thence North 88° 15' 11" West a distance of 99.74 feet; thence North 77° 02' 40" West a distance of 55.32 feet; thence North 27° 43' 59" West a distance of 96.71 feet; thence North 22° 05' 53" West a distance of 131.12 feet; thence North 55° 53' 07" West a distance of 57.53 feet; thence North 21° 55' 41" East a distance of 79.00 feet; thence North 37° 00' 53" West a distance of 115.42 feet; thence North 16° 10' 08" West a distance of 191.55 feet; thence North 50° 52' 06" West a distance of 54.21 feet; thence North 14° 36' 06" East a distance of 74.96; thence North 05° 39' 03" West a distance of 155.14 feet; thence North 20° 34' 51" West a distance of 88.19 feet; thence North 02° 05' 34" East a distance of 199.12 feet; thence North 23° 21' 52" East a distance of 194,67 feet; thence North 07° 44' 07" East a distance of 195.18 feet; thence North 80° 26' 05" West a distance of 255.73 feet; thence North 07° 00' 05" East a distance of 105.23 feet; thence North 59° 21' 37" East a distance of 200.09 feet to a point which bears South 88°

52' 36" East a distance of 2,046.83 feet and North 1,689.88 feet from the Southwest corner of said Section 12.

Bearings are based on the Oregon Coordinate System, North Zone.

The parcel of land to which this description applies contains 0.108 acres, or 4,725 square feet, more or less.

PARCEL 2 - Temporary Construction Easement

A parcel of land lying in the Southwest one-quarter of Section 12, Township 3 South, Range 1 West, W.M., Clackamas County, Oregon and, being a portion of that property conveyed as Parcel I in the Deed to Nancy Maves Hemstreet, recorded March 22, 1993 as Document No. 93-18382, Clackamas County Book of Records; the said parcel being that portion of said property within a 60 foot wide strip, lying 30 feet on each side of the facility, the centerline of which is described above in PARCEL 1.

EXCEPTING THEREFROM all that portion described above as PARCEL 1.

Bearings are based on the Oregon Coordinate System, North Zone.

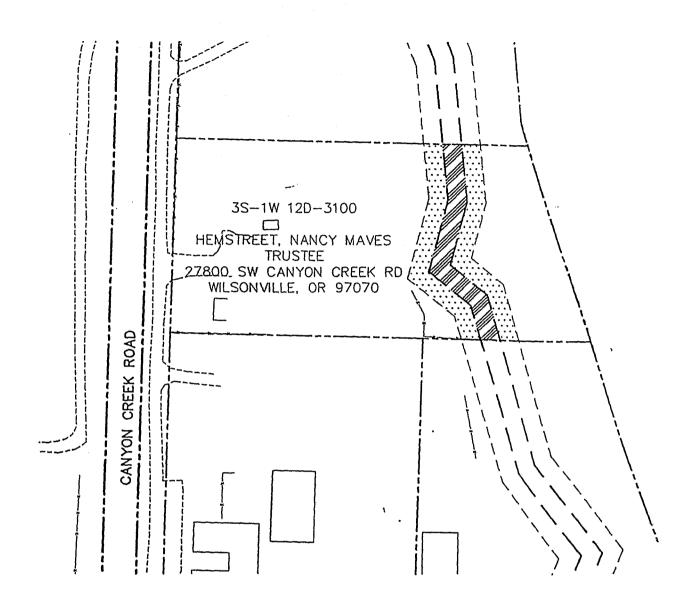
The parcel of land to which this description applies contains 0.219 acres, or 9,550 square feet, more or less.

GRA, DEA Inc. 2-26-96


GRA:kyglo:\project\w\wilx0011\hemstree.leg

REGISTERED PROFESSIONAL LAND SURVEYOR OREGON JULY 25, 1990 GARY R. ANDERSON 2434

Renewal 12/31/97

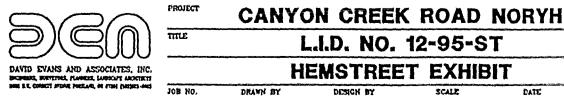






PERMANENT UTILITY FACILITIES EASEMENT

TEMPORARY CONSTRUCTION EASEMENT



1111 2 001

L.I.D. NO. 12-95-ST HEMSTREET **EXHIBIT** DESIGN BY SCALE TAG

DATE -**1** . 1000

EXHIBIT F

Page 1 of 2

WILX0011 L.I.D. No. 12-95-ST Canyon Creek Road North City of Wilsonville, Oregon GRA, DEA Inc. 2-26-96 Parcel(s) 2 Spring, William Z. 27700 S.W. Canyon Creek Rd. Wilsonville, OR 97070 Clackamas County Document No. 90-60055 3S-1W-12D-3000

PARCEL 1 - Permanent Utility Facilities Easement

A parcel of land lying in the Southwest one-quarter of Section 12, Township 3 South, Range 1 West, W.M., Clackamas County, Oregon and, being a portion of that property conveyed in the Deed to William Z. Spring, recorded December 5, 1990 as Document No. 90-60055, Clackamas County Book of Records; the said parcel being that portion of said property within a 20 foot wide strip, lying 10 feet on each side of the facility, the center line of which is more particularly described as follows:

Beginning at a point South 88° 52' 36" East, a distance of 2,632.47 feet along the South line of said Section 12, and South 715.52 feet from the Southwest corner of said Section 12; thence North 13° 54' 09" East a distance of 108.60 feet; thence North 08° 42' 11" West a distance of 33.67 feet; thence North 11° 37' 19" West a distance of 75.13 feet; thence North 30° 39' 21" West a distance of 130.99 feet; thence North 14° 18' 26" West a distance of 179.32 feet; thence North 23° 33' 44" West a distance of 163.91 feet; thence North 88° 15' 11" West a distance of 99.74 feet; thence North 77° 02' 40" West a distance of 55.32 feet; thence North 27° 43' 59" West a distance of 96.71 feet; thence North 22° 05' 53" West a distance of 131.12 feet; thence North 55° 53' 07" West a distance of 57.53 feet; thence North 21° 55' 41" East a distance of 79.00 feet; thence North 37° 00' 53" West a distance of 115.42 feet; thence North 16° 10' 08" West a distance of 191.55 feet; thence North 50° 52' 06" West a distance of 54.21 feet; thence North 14° 36' 06" East a distance of 74.96; thence North 05° 39' 03" West a distance of 155.14 feet; thence North 20° 34' 51" West a distance of 88.19 feet; thence North 02° 05' 34" East a distance of 199.12 feet; thence North 23° 21' 52" East a distance of 194.67 feet; thence North 07° 44' 07" East a distance of 195.18 feet; thence North 80° 26' 05" West a distance of 255.73 feet; thence North 07° 00' 05" East a distance of 105.23 feet; thence North 59° 21' 37" East a distance of 200.09 feet to a point which bears South 88° 52' 36" East a distance of 2,046.83 feet and North 1,689.88 feet from the Southwest corner of said Section 12.

Spring Page 2 of 2

Bearings are based on the Oregon Coordinate System, North Zone.

The parcel of land to which this description applies contains 0.086 acres, or 3,725 square feet, more or less.

PARCEL 2 - Temporary Construction Easement

A parcel of land lying in the Southwest one-quarter of Section 12, Township 3 South, Range 1 West, W.M., Clackamas County, Oregon and, being a portion of that property conveyed in the Deed to William Z. Spring, recorded December 5, 1990 as Document No. 90-60055, Clackamas County Book of Records; the said parcel being that portion of said property within a 60 foot wide strip, lying 30 feet on each side of the facility, the centerline of which is described above in PARCEL 1.

EXCEPTING THEREFROM all that portion described above as PARCEL 1.

Bearings are based on the Oregon Coordinate System, North Zone.

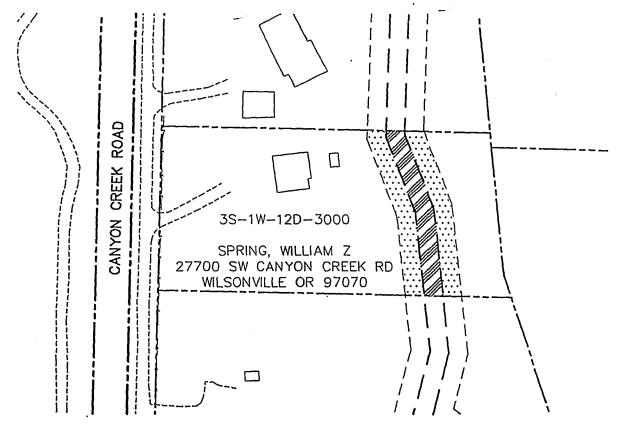
The parcel of land to which this description applies contains 0.171 acres, or 7,450 square feet, more or less.

GRA, DEA Inc. 2-26-96


GRA:kyglo:\project\w\wilx0011\

REGISTERED PROFESSIONAL AND SURVEYOR OREGON JULY 25, 1990 GARY R. ANDERSON 2434 Renaul 12/31/97

DAVID EVANS AND ASSOCIATES, INC. A PROFESSIONAL SERVICES CONSULTING FIRM







PERMANENT UTILITY FACILITIES EASEMENT



TEMPORARY CONSTRUCTION EASEMENT



PROJECT CANYON CREEK ROAD NORTH TITLE L.I.D. NO. 12-95-ST SPRING EXHIBIT JOD NO. DRAWN BY DESKIN BY SCALE DATE WILX COIL TAS • GRA I" * 100' 2-26-96

EXHIBIT G

Page 1 of 2

WILX0011 L.I.D. No. 12-95-ST Canyon Creek Road North .City of Wilsonville, Oregon GRA, DEA Inc. 2-26-96 Parcel(s) 2 Schock, Terry D. & Carolyn A. 27650 S.W. Canyon Creek Rd. Clackamas County Document No. 95-72751 3S-1W-12D-3001

PARCEL 1 - Permanent Utility Facilities Easement

A parcel of land lying in the Southwest one-quarter of Section 12, Township 3 South, Range 1 West, W.M., Clackamas County, Oregon and, being a portion of that property conveyed in the Deed to Terry D. Schock and Carolyn A. Schock, recorded November 20, 1995 as Document No. 95-72751, Clackamas County Book of Records; the said parcel being that portion of said property within a 20 foot wide strip, lying 10 feet on each side of the facility, the center line of which is more particularly described as follows:

Beginning at a point South 88° 52' 36" East, a distance of 2,632.47 feet along the South line of said Section 12, and South 715.52 feet from the Southwest corner of said Section 12; thence North 13° 54' 09" East a distance of 108.60 feet; thence North 08° 42' 11" West a distance of 33.67 feet; thence North 11° 37' 19" West a distance of 75.13 feet; thence North 30° 39' 21" West a distance of 130.99 feet; thence North 14° 18' 26" West a distance of 179.32 feet; thence North 23° 33' 44" West a distance of 163.91 feet; thence North 88° 15' 11" West a distance of 99.74 feet; thence North 77° 02' 40" West a distance of 55.32 feet; thence North 27° 43' 59" West a distance of 96.71 feet; thence North 22° 05' 53" West a distance of 131.12 feet; thence North 55° 53' 07" West a distance of 57.53 feet; thence North 21° 55' 41" East a distance of 79.00 feet; thence North 37° 00' 53" West a distance of 115.42 feet; thence North 16° 10' 08" West a distance of 191.55 feet; thence North 50° 52' 06" West a distance of 54.21 feet; thence North 14° 36' 06" East a distance of 74.96; thence North 05° 39' 03" West a distance of 155.14 feet; thence North 20° 34' 51" West a distance of 88.19 feet; thence North 02° 05' 34" East a distance of 199.12 feet; thence North 23° 21' 52" East a distance of 194.67 feet; thence North 07° 44' 07" East a distance of 195.18 feet; thence North 80° 26' 05" West a distance of 255.73 feet; thence North 07° 00' 05" East a distance of 105.23 feet: thence North 59° 21' 37" East a distance of 200.09 feet to a point which bears South 88° 52' 36" East a distance of 2,046.83 feet and North 1,689.88 feet from the Southwest corner of said Section 12.



Bearings are based on the Oregon Coordinate System, North Zone.

The parcel of land to which this description applies contains 0.087 acres, or 3,795 square feet, more or less.

PARCEL 2 - Temporary Construction Easement

A parcel of land lying in the Southwest one-quarter of Section 12, Township 3 South, Range 1 West, W.M., Clackamas County, Oregon and, being a portion of that property conveyed in the Deed to Terry D. Schock and Carolyn A. Schock, recorded November 20, 1995 as Document No. 95-72751, Clackamas County Book of Records; the said parcel being that portion of said property within a 60 foot wide strip, lying 30 feet on each side of the facility, the centerline of which is described above in PARCEL 1.

EXCEPTING THEREFROM all that portion described above as PARCEL 1.

Bearings are based on the Oregon Coordinate System, North Zone.

The parcel of land to which this description applies contains 0.174 acres, or 7,590 square feet, more or less.

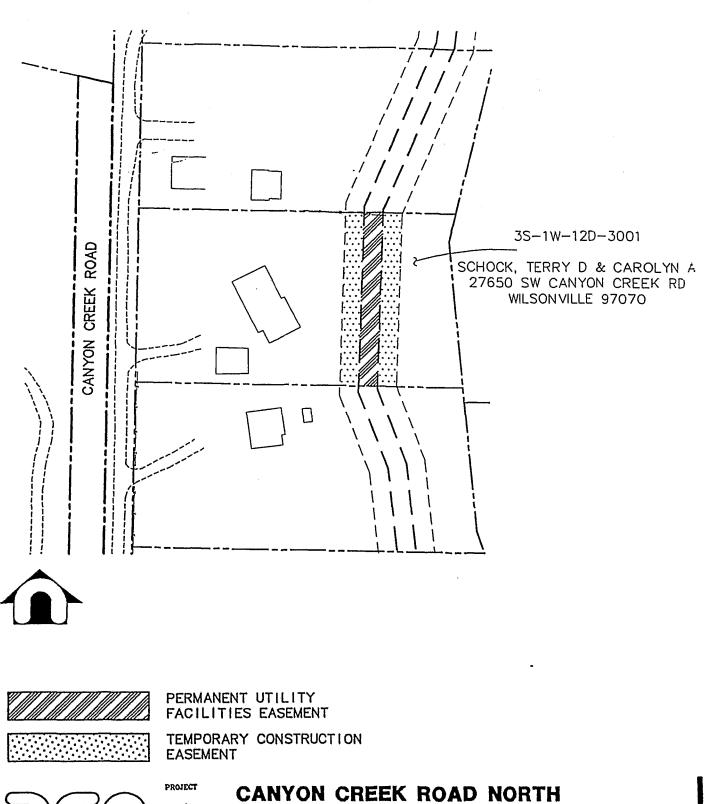
GRA, DEA Inc. 2-26-96

GRA:kyglo:\project\w\wilx0011\schock.leg

REGISTERED PROFESSIONAL AND SURVEYOR OREGON JULY 25, 1990 GARY R. ANDERSON 2434 Renewal 12/31/97



DAVID EVANS AND ASSOCIATES, INC. A professional services consulting firm





DAVID EVANS AND ASSOCIATES, INC. ENGREDE, BANGTOR, PLANER, LABOCATE DIGETERS BOD EV, COMMIT ATDAM FORTLAR, OF STREE GREET-MC
 CANYON CREEK ROAD NORTH

 TITLE
 L.I.D. NO. 12-95-ST

 SCHOCK EXHIBIT

 JOB NO.
 DRAWN BY

 UILLX COIL
 TAS

 *GRA
 1" + 100"

 2-26-96

EXHIBIT H

Page 1 of 2

WILX0011 L.I.D. No. 12-95-ST Canyon Creek Road North City of Wilsonville, Oregon GRA, DEA Inc. 2-26-96 Parcel 2 Keister, Richard E. P.O. Box 821 Wilsonville, OR 97070 Clackamas County Document No.73-08824 3S-1W-12D-2901

PARCEL 1 - Permanent Utility Facilities Easement

A parcel of land lying in the Southwest one-quarter of Section 12, Township 3 South, Range 1 West, W.M., Clackamas County, Oregon and, being a portion of that property conveyed in the Deed to Richard E. Keister, recorded March 27, 1973 as Document No. 73-08824, Clackamas County Book of Records; the said parcel being that portion of said property within a 20 foot wide strip, lying 10 feet on each side of the facility, the center line of which is more particularly described as follows:

Beginning at a point South 88° 52' 36" East, a distance of 2,632.47 feet along the South line of said Section 12, and South 715.52 feet from the Southwest corner of said Section 12; thence North 13° 54' 09" East a distance of 108.60 feet; thence North 08° 42' 11" West a distance of 33.67 feet; thence North 11° 37' 19" West a distance of 75.13 feet; thence North 30° 39' 21" West a distance of 130.99 feet; thence North 14° 18' 26" West a distance of 179.32 feet; thence North 23° 33' 44" West a distance of 163.91 feet; thence North 88° 15' 11" West a distance of 99.74 feet; thence North 77° 02' 40" West a distance of 55.32 feet; thence North 27° 43' 59" West a distance of 96.71 feet; thence North 22° 05' 53" West a distance of 131.12 feet; thence North 55° 53' 07" West a distance of 57.53 feet; thence North 21° 55' 41" East a distance of 79.00 feet; thence North 37° 00' 53" West a distance of 115.42 feet; thence North 16° 10' 08" West a distance of 191.55 feet; thence North 50° 52' 06" West a distance of 54.21 feet; thence North 14° 36' 06" East a distance of 74.96; thence North 05° 39' 03" West a distance of 155.14 feet; thence North 20° 34' 51" West a distance of 88.19 feet; thence North 02° 05' 34" East a distance of 199.12 feet; thence North 23° 21' 52" East a distance of 194.67 feet; thence North 07° 44' 07" East a distance of 195.18 feet; thence North 80° 26' 05" West a distance of 255.73 feet; thence North 07° 00' 05" East a distance of 105.23 feet: thence North 59° 21' 37" East a distance of 200.09 feet to a point which bears South 88° 52' 36" East a distance of 2,046.83 feet and North 1,689.88 feet from the Southwest corner of said Section 12.



Keister Page 2 of 2

Bearings are based on the Oregon Coordinate System, North Zone.

The parcel of land to which this description applies contains 0.089 acres, or 3,885 square feet, more or less.

PARCEL 2 - Temporary Construction Easement

A parcel of land lying in the Southwest one-quarter of Section 12, Township 3 South, Range 1 West, W.M., Clackamas County, Oregon and, being a portion of that property conveyed in the Deed to Richard E. Keister, recorded March 27, 1973 as Document No. 73-08824, Clackamas County Book of Records; the said parcel being that portion of said property within a 60 foot wide strip, lying 30 feet on each side of the facility, the centerline of which is described above in PARCEL 1.

EXCEPTING THEREFROM all that portion described above as PARCEL 1.

Bearings are based on the Oregon Coordinate System, North Zone.

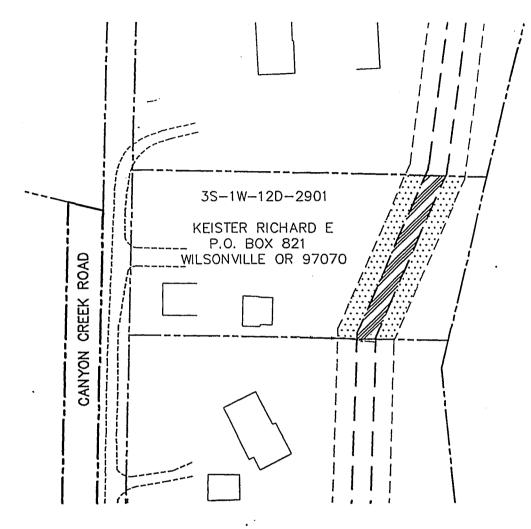
The parcel of land to which this description applies contains 0.178 acres, or 7,765 square feet, more or less.

GRA, DEA Inc. 2-26-96

GRA:kyg\o:\project\w\wilx0011\keister.leg

REGISTERED PROFESSIONAL LAND SURVEYOR OREGON JULY 25, 1990 GARY R. ANDERSON 2434 Renewal 12/31/97

DAVID EVANS AND ASSOCIATES, INC. A PROFESSIONAL SERVICES CONSULTING FIRM







PERMANENT UTILITY FACILITIES EASEMENT

TITLE

JOB NO.



TEMPORARY CONSTRUCTION EASEMENT



DAVID EVANS AND ASSOCIATES DIC TTORS FLUMIDE LAS -----

PROJECT **CANYON CREEK ROAD NORTH** L.I.D. NO. 12-95-ST **KEISTER EXHIBIT**

DRAWN BY DESIGN BY WILX OOII TAS

-GRA

DATE 1" = 100' 2-26-90

SCALE

EXHIBIT I

Page 1 of 2

WILX0011

L.I.D. No. 12-95-ST Canyon Creek Road North City of Wilsonville, Oregon GRA, DEA Inc. 2-26-96 Parcel(s) 2 Madrid, Herman A. & Inez C. 27490 SW Canyon Creek Rd. Wilsonville, OR 97070 Clackamas County Document No. 74-16369 3S-1W-12D-2900



PARCEL 1 - Permanent Utility Facilities Easement

A parcel of land lying in the Southwest one-quarter of Section 12, Township 3 South, Range 1 West, W.M., Clackamas County, Oregon and, being a portion of that property conveyed in the Deed to Herman A. Madrid and Inez C. Madrid, recorded June 14, 1974 as Document No. 74-16369, Clackamas County Book of Records; the said parcel being that portion of said property within a 20 foot wide strip, lying 10 feet on each side of the facility, the center line of which is more particularly described as follows:

Beginning at a point South 88° 52' 36" East, a distance of 2,632.47 feet along the South line of said Section 12, and South 715.52 feet from the Southwest corner of said Section 12; thence North 13° 54' 09" East a distance of 108.60 feet; thence North 08° 42' 11" West a distance of 33.67 feet; thence North 11° 37' 19" West a distance of 75.13 feet; thence North 30° 39' 21" West a distance of 130.99 feet; thence North 14° 18' 26" West a distance of 179.32 feet; thence North 23° 33' 44" West a distance of 163.91 feet; thence North 88° 15' 11" West a distance of 99.74 feet; thence North 77° 02' 40" West a distance of 55.32 feet; thence North 27° 43' 59" West a distance of 96.71 feet; thence North 22° 05' 53" West a distance of 131.12 feet; thence North 55° 53' 07" West a distance of 57.53 feet; thence North 21° 55' 41" East a distance of 79.00 feet; thence North 37° 00' 53" West a distance of 115.42 feet; thence North 16° 10' 08" West a distance of 191.55 feet; thence North 50° 52' 06" West a distance of 54.21 feet; thence North 14° 36' 06" East a distance of 74.96; thence North 05° 39' 03" West a distance of 155.14 feet; thence North 20° 34' 51" West a distance of 88.19 feet; thence North 02° 05' 34" East a distance of 199.12 feet; thence North 23° 21' 52" East a distance of 194.67 feet; thence North 07° 44' 07" East a distance of 195.18 feet; thence North 80° 26' 05" West a distance of 255.73 feet; thence North 07° 00' 05" East a distance of 105.23 feet; thence North 59° 21' 37" East a distance of 200.09 feet to a point which bears South 88° 52' 36" East a distance of 2,046.83 feet and North 1,689.88 feet from the Southwest corner of said Section 12.



Bearings are based on the Oregon Coordinate System, North Zone.

The parcel of land to which this description applies contains 0.344 acres, or 14,985 square feet, more or less.

PARCEL 2 - Temporary Construction Easement

A parcel of land lying in the Southwest one-quarter of Section 12, Township 3 South, Range 1 West, W.M., Clackamas County, Oregon and, being a portion of that property conveyed in the Deed to Herman A. Madrid and Inez C. Madrid, recorded June 14, 1974 as Document No. 74-16369, Clackamas County Book of Records; the said parcel being that portion of said property within a 60 foot wide strip, lying 30 feet on each side of the facility, the centerline of which is described above in PARCEL 1.

EXCEPTING THEREFROM all that portion described above as PARCEL 1.

Bearings are based on the Oregon Coordinate System, North Zone.

The parcel of land to which this description applies contains 0.678 acres, or 29,555 square feet, more or less.

GRA, DEA Inc. 2-26-96

GRA:kyg\o:\project\w\wilx0011\madrid.leg

REGISTERED PROFESSIONAL AND SURVEYOR OREGON JULY 25, 1990 GARY R. ANDERSON 2434 Renewal 12/31/97

DAVID EVANS AND ASSOCIATES, INC. A PROFESSIONAL SERVICES CONSULTING FIRM



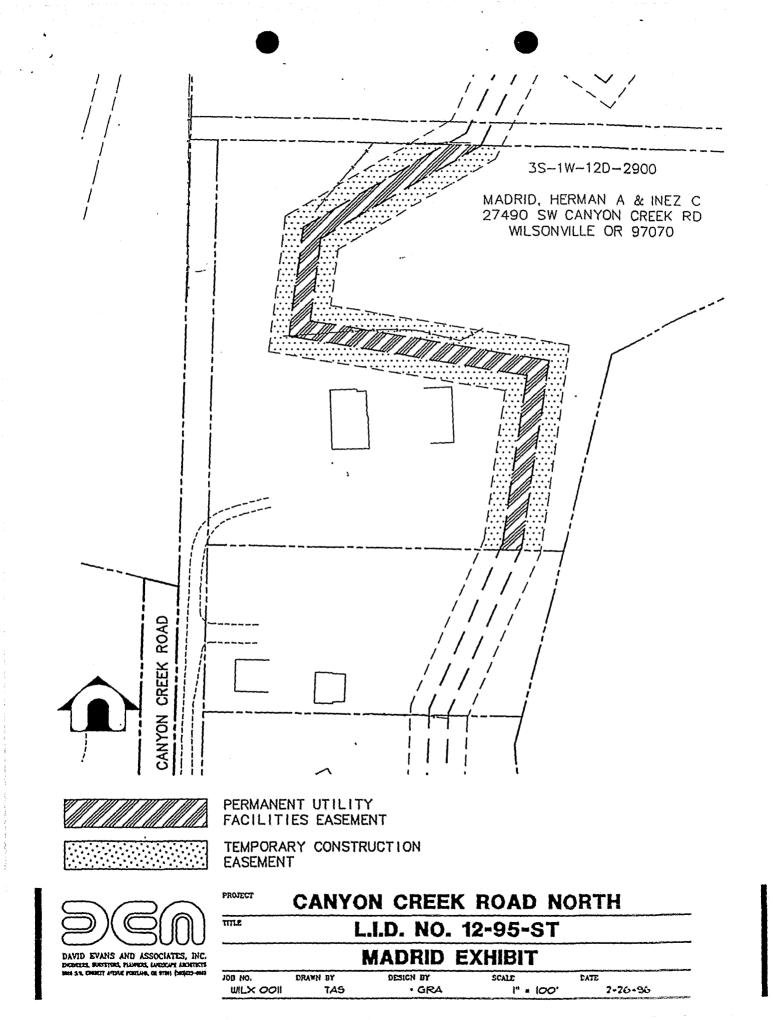


EXHIBIT J

WILX0011 L.I.D. No. 12-95-ST Canyon Creek Road North City of Wilsonville, Oregon GRA, DEA Inc. 2-26-96 Parcel(s) 1 Keister, Richard E. & Madrid, Herman A. & Inez C. 27490 SW Canyon CreekRd. Wilsonville, OR 97070 Clackamas County – Document No. 80-14824 3S-1W-12D-3400

DGN

PARCEL 1 - Street Dedication

A parcel of land lying in the Southwest one-quarter of Section 12, Township 3 South, Range 1 West, W.M., Clackamas County, Oregon and, being all of that property conveyed in the Deed to Richard E Keister and Herman A. Madrid, recorded April 22, 1980 as Document No. 80-14824, Clackamas County Book of Records; the said parcel of land being more particularly described as follows:

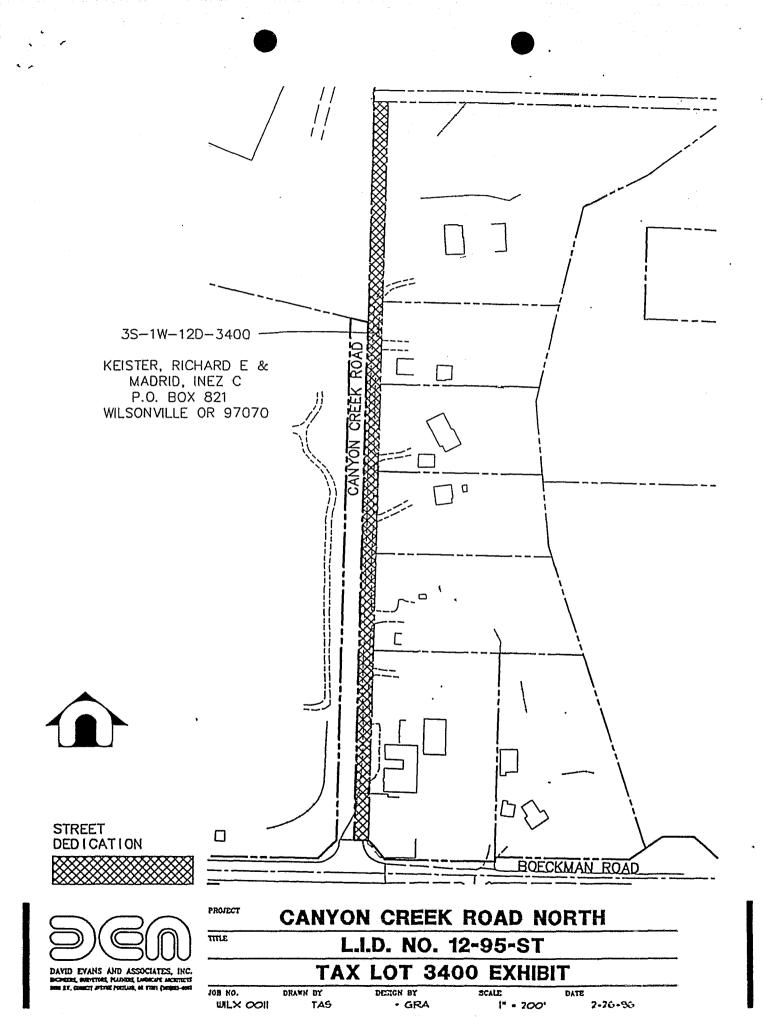
A 30 foot strip lying Easterly and adjacent to the East line of the G. Failmezger tract as recorded in Book 157, Page 585, Deed Records, said 30 foot strip to extend from the Northerly right of way line of Boeckman Road to the Northerly line of that tract conveyed to Herman A. Madrid and Inez C. Madrid as Recorder's Fee No. 74-16369.

The parcel of land to which this description applies contains 1.111 acres, or 48,385 square feet, more or less outside of existing right-of-way.

GRA, DEA Inc. 2-26-96

GRA:kyglo:\project\w\wilx0011\madrid.leg

REGISTERED PROFESSIONAL AND SURVEYOR OREGON JULY 25, 1990 GARY R. ANDERSON 2434 Renewal 12/31/97



WILSONVILLE in OREGON

30000 SW Town Center Loop E

Wilsonville, Oregon 97070 FAX (503) 682-1015

(503) 682-1011

COMMUNITY DEVELOPMENT DEPARTMENT STAFF REPORT & RECOMMENDATION

DATE: March 4, 1996

TO: Honorable Mayor and City Councilors

FROM: C.J. Sylvester Urban Renewal Project Manager

SUBJECT: Acquisition of Right-of-Way and Easements in Association with LID No. 12-95-ST

<u>SUMMARY</u>: Through previous City Council actions, the formation and construction of the public improvements associated with LID No. 12-95-ST have been authorized. Acquisition of right-of-way and easements necessary for the construction of those improvements is now necessary.

<u>RECOMMENDATION</u>: Staff respectfully recommends that the City Council adopt the attached resolution authorizing the City to negotiate and acquire the land necessary for the construction of the public improvements.

DISCUSSION: The City Council has formed and authorized the construction of public improvements associated with Local Improvement District No. 12-95-ST. To allow for the construction of the improvements, right-of-way and easements adjacent, through and across private property is necessary. The legal descriptions before you this evening represent acquisitions for sewer easements across nine properties, and road acquisition from two property owners. The balance of the acquisitions required for this project will be brought before Council in the next thirty days.

Ø.J. Sylvester Urban Renewal Project Manager

CJS/bgs

2/24/94

Date

bobbie's folder staff lid 12-95-ST

"Serving The Community With Pride" .