RESOLUTION NO. 2448

A RESOLUTION OF THE CITY OF WILSONVILLE AUTHORIZING ACQUISITION OF PROPERTY AND PROPERTY INTERESTS RELATED TO THE INSTALLATION OF STREETLIGHTS ON BURNS WAY (STREETLIGHT INFILL PROJECT 4696).

WHEREAS, under and by virtue of the laws of the State of Oregon, the City of Wilsonville is duly authorized and lawfully empowered to construct certain planned public improvement projects, and to acquire real property as may be deemed necessary and proper for such planned public improvements; and

WHEREAS, Burns Way was constructed without streetlights; and

WHEREAS, the City's fiscal year 2013-14 budget includes Streetlight Infill Project 4696; and

WHEREAS, in order to install the needed streetlights the City needs to acquire two separate 50 square-foot areas of property from tax lots 31S12 402 and 3S1W1 1510, both owned by Sysco/Continental Food Services of Portland, Inc.; and

WHEREAS, the property interests to be acquired for the Project are legally described in Exhibits A and B, attached hereto and incorporated herein by reference; and

WHEREAS, the acquisition of the properties described in Exhibits A and B are necessary and will benefit the general public and will be used for public purposes; and

WHEREAS, the City acquires real property in accordance with guidelines set forth in its Urban Renewal Agency's adopted "Appraisal and Acquisition Policies" and the ODOT Right of Way Manual; and

WHEREAS, in comparing the cost amount for the aforementioned construction and the property interest along with the existing use of the subject property, the alternative presented herein reflects the least amount of property interest to ensure safe, efficient and adequate public improvements; and

WHEREAS, construction of the project will begin in the spring or summer of 2014 after needed property interests have been acquired; and

WHEREAS, title to the acquired property interest shall vest directly in the name of the City of Wilsonville to provide for necessary care, maintenance, and public safety authority.

NOW, THEREFORE, THE CITY OF WILSONVILLE RESOLVES AS FOLLOWS:

1. The City Council finds that there is a public necessity for the construction of the

aforementioned streetlights, that the property described in Exhibits A and B is necessary for the

construction of said public improvements, and that the proposed street improvements are planned

and located in a manner which will be most compatible with the greatest public good and the

least private injury.

2. City staff and the City Attorney are authorized and directed to negotiate with the

owners of the real property herein described as to the compensation be paid for the acquisition of

the property, and in the event agreement cannot be reached, to return to the City Council to seek

final authorization to commence and prosecute to final determination such proceedings as may be

necessary, including condemnation of the property, to acquire the real property and interest

therein, and that upon the filing of such proceeding may seek immediate possession of the real

property described in Exhibits A and B in order to complete construction of the Project in a

timely and efficient manner.

3. Title to the acquired right of way shall vest directly in the name of the City of

Wilsonville.

ADOPTED by the City Council of the City of Wilsonville at a regular meeting thereof

this 6th day of January, 2014, and filed with the Wilsonville City Recorder this date.

Tim Knapp, Mayor	

ATTEST:

Sandra C. King, MMC, City Recorder

SUMMARY OF VOTES:

Mayor Knapp

Councilor Starr

Councilor Goddard

Councilor Fitzgerald

Councilor Stevens

Exhibits

Exhibit A – Sysco acquisition no. 1

Exhibit B – Sysco acquisition no. 2

EXHIBIT A

ENGINEERING PLANNING FORESTRY

13910 S.W. Galbreath Dr., Suite 100 Sherwood, Oregon 97140 Phone: (503) 925-8799

Fax: (503) 925-8969

AKS Job #3847



LANDSCAPE ARCHITECTURE SURVEYING

AKS Group of Companies: SHERWOOD, OREGON SALEM, OREGON VANCOUVER, WASHINGTON www.aks-eng.com

LEGAL DESCRIPTION

Public Right-of-Way Dedication Burns Way Street Lighting Tax Map 3S 1 1, Tax Lot 1510

Real property being a tract of land situated in the Southwest One-Quarter of Section 1, Township 3 South, Range 1 West, Willamette Meridian, City of Wilsonville, Washington County, Oregon and being more particularly described as follows:

Beginning at the northwest corner of Parcel 1 of Partition Plat 1991-159, also being the southerly right-of-way line of SW Burns Way (30.00 feet from centerline); thence along said right-of-way line along a curve to the right with a Radius of 630.00 feet, a Delta of 28°48'32", a Length of 316.77 feet, and a Chord of North 73°18'22" West 313.44 feet to a point; thence North 58°54'06" West 7.76 feet to the **True Point of Beginning**; thence South 31°05'54" West 5.00 feet to a point; thence North 58°54'06" West 10.00 feet to a point; thence North 31°05'54" East 5.00 feet to a point on said right-of-way line; thence along said right-of-way line South 58°54'06" East 10.00 feet to the **True Point of Beginning**.

The above described tract of land contains 50 square feet, more or less.

Property Vested In: Sysco/Continental Food Services of Portland, Inc. Tax Map 3S 1 1, Tax Lot 1510

12/06/2013

REGISTERED PROFESSIONAL LAND SURVEYOR

> OREGÓN JANUARY 9, 2007 NICK WHITE 70652LS

RENEWS: 6/30/14

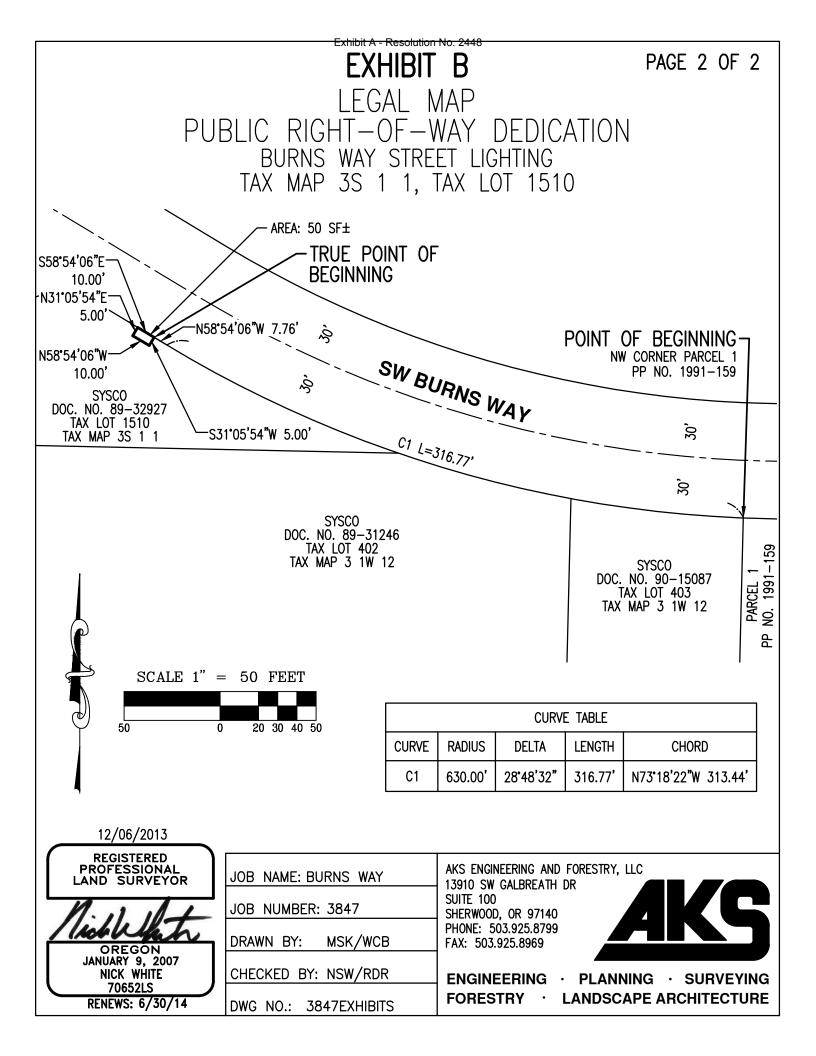


EXHIBIT A

ENGINEERING PLANNING FORESTRY

13910 S.W. Galbreath Dr., Suite 100 Sherwood, Oregon 97140 Phone: (503) 925-8799

Fax: (503) 925-8969

AKS Job #3847



LANDSCAPE ARCHITECTURE SURVEYING

AKS Group of Companies: SHERWOOD, OREGON SALEM, OREGON VANCOUVER, WASHINGTON www.aks-eng.com

LEGAL DESCRIPTION

Public Right-of-Way Dedication Burns Way Street Lighting Tax Map 3 1W 12, Tax Lot 402

Real property being a tract of land situated in the Northwest One-Quarter of Section 12, Township 3 South, Range 1 West, Willamette Meridian, City of Wilsonville, Clackamas County, Oregon and being more particularly described as follows:

Beginning at the northwest corner of Parcel 1 of Partition Plat 1991-159, also being the southerly right-of-way line of SW Burns Way (30.00 feet from centerline); thence along said right-of-way line along a curve to the right with a Radius of 630.00 feet, a Delta of 08°28'10", a Length of 93.13 feet, and a Chord of North 83°28'33" West 93.04 feet to the **True Point of Beginning**; thence South 11°12'49" West 5.02 feet to a point; thence North 78°47'11" West 10.00 feet to a point; thence North 11°12'49" East 5.02 feet to a point on said right-of-way line; thence along said right-of-way line along a non-tangent curve to the left with a Radius of 630.00 feet, a Delta of 00°54'34", a Length of 10.00 feet, and a Chord of South 78°47'11" East 10.00 feet to the **True Point of Beginning**.

The above described tract of land contains 50 square feet, more or less.

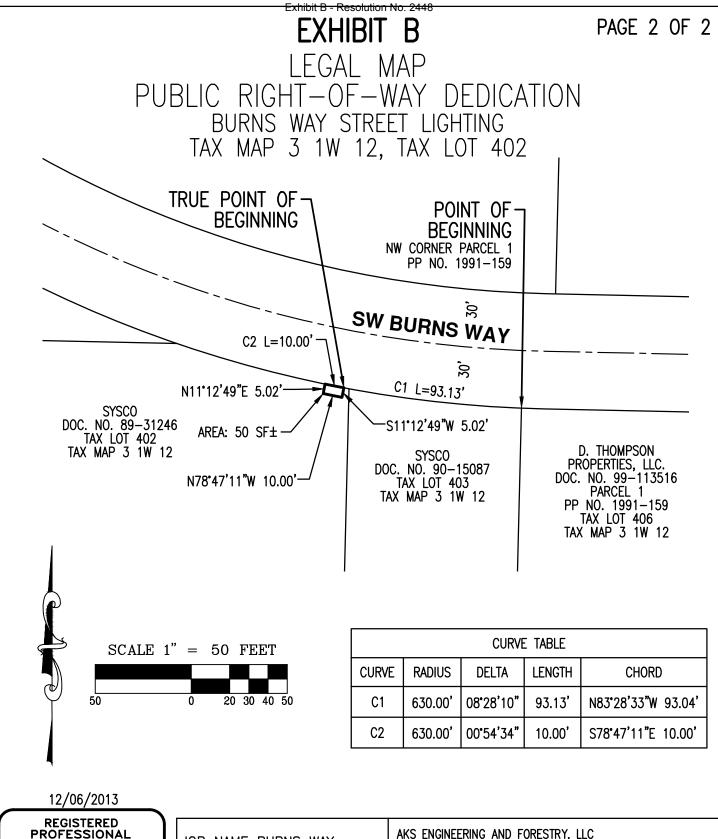
Property Vested In: Sysco/Continental Food Services of Portland, Inc. Tax Map 3 1W 12, Tax Lot 402

12/06/2013

REGISTERED PROFESSIONAL LAND SURVEYOR

> OREGON JANUARY 9, 2007 NICK WHITE 70652LS

RENEWS: 6/30/14





70652LS

RENEWS: 6/30/14

JOB NAME: BURNS WAY

JOB NUMBER: 3847

DRAWN BY: MSK/WCB

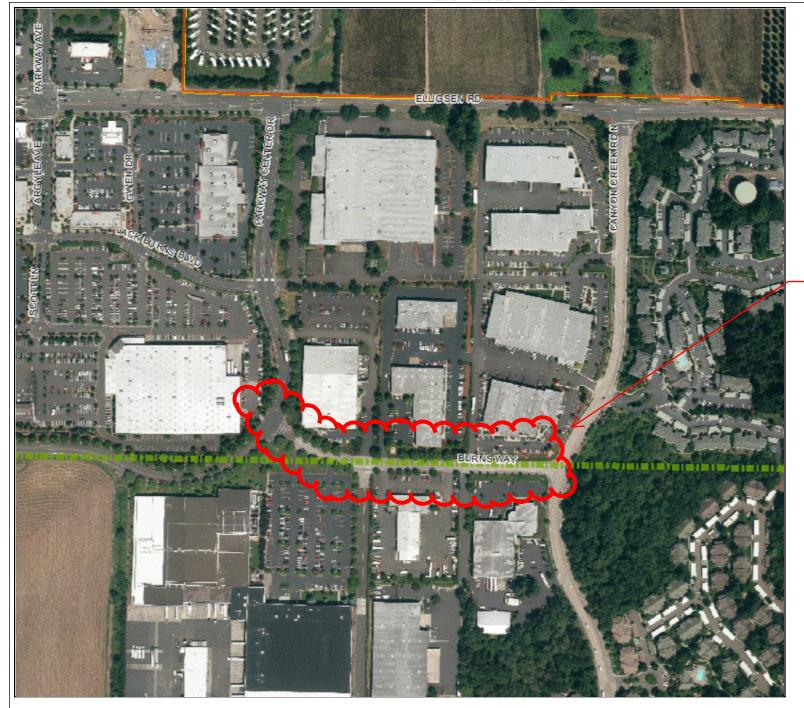
CHECKED BY: NSW/RDR

DWG NO.: 3847EXHIBITS

13910 SW GALBREATH DR
SUITE 100
SHERWOOD, OR 97140
PHONE: 503.925.8799
FAX: 503.925.8969

ENGINEERING • PLANNING • SURVEYING

ENGINEERING · PLANNING · SURVEYING FORESTRY · LANDSCAPE ARCHITECTURE



Project Area

Scale 1:4,000 1 in = 333 ft